North Central "From the Rockies to the Great Lakes"

Climate and Drought Outlook Webinar Thursday, May 16, 2019

Martha Shulski Nebraska State Climatologist University of Nebraska - Lincoln

Jim Noel Hydrologist NWS Ohio River Forecast Center





Midwest Climate Hub **U.S. DEPARTMENT OF AGRICULTURE**





General information

- Providing climate services to the Central Region
 - Collaboration between:
 - NOAA National Centers for Environmental Information
 - American Association of State Climatologists
 - Midwestern and High Plains Regional Climate Centers
 - NOAA's Climate Prediction Center
 - National Drought Mitigation Center
- Next Climate/Drought Outlook Webinar
 - June 20th, 2019 by Kelsey Jensco, Montana State Climate Office
- Access to Future Climate Webinars and Information

http://www.drought.gov/drought/content/regional-programs/regional-drought-webinars

• Past recorded presentations and slides can be found here:

http://mrcc.isws.illinois.edu/webinars.htm http://www.hprcc.unl.edu/webinars.php

• Open for questions at the end

Agenda for today

- Antecedent conditions
- Current conditions
- Impacts around the region
- Climate outlooks
- Hydrologic concerns
- Questions/Comments





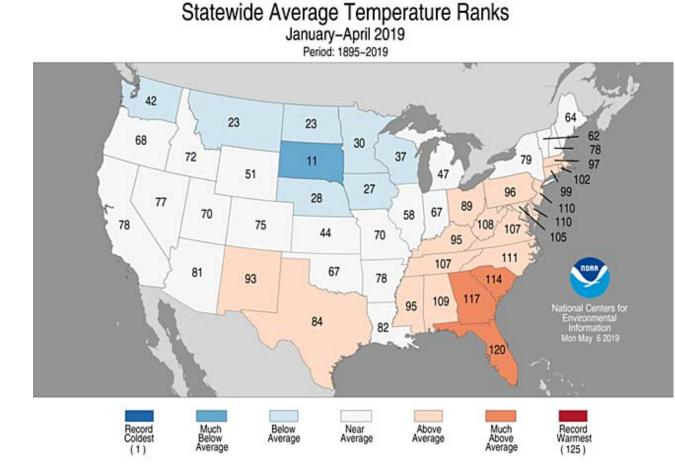
The last 12 months

Period: 1895-2019 122 122 National Centers for Environmental Information Mon May 6 2019 Record Driest (1) Much Below Average Much Above Average Record Wettest (124) Below Near Average Above Average Average

Statewide Precipitation Ranks May 2018–April 2019

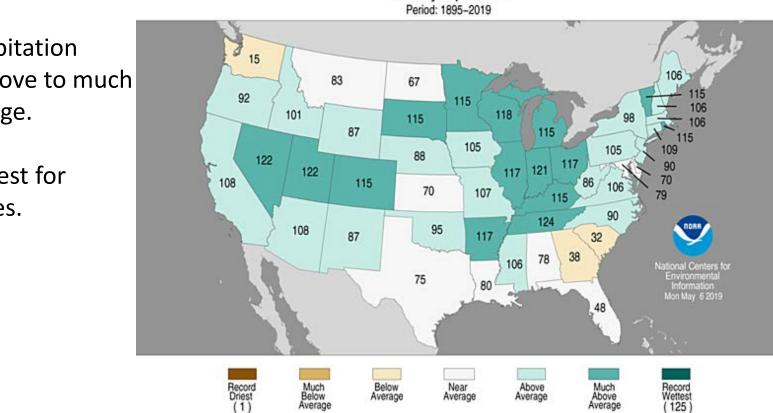
 Much above average to record wettest for large part of the region.

2019 Year-to-date



- Cool overall for much of north-central U.S. this year.
- SD 11th coldest.

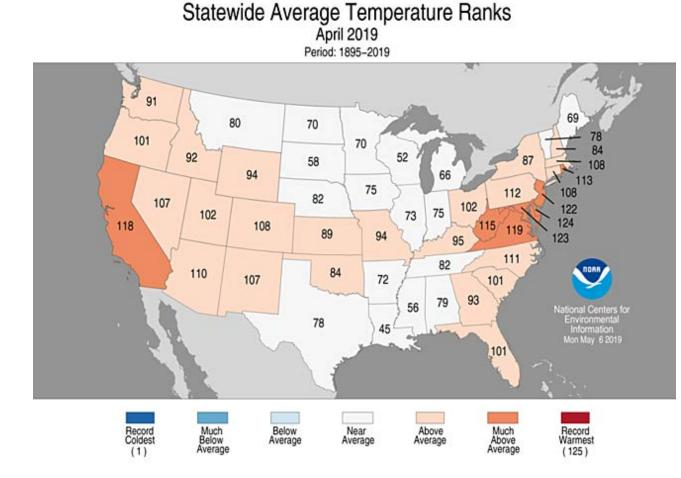
2019 Year-to-date



Statewide Precipitation Ranks January-April 2019

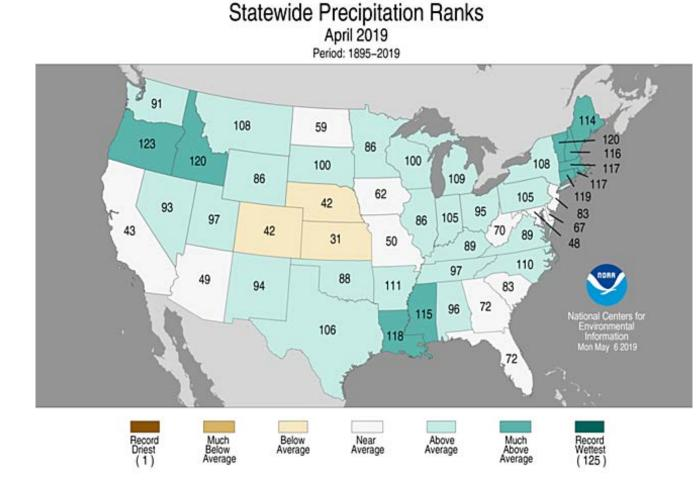
- Broad precipitation trend for above to much above average.
- Top 10 wettest for several states.

April temperatures



 Near average temperatures for much of the region.

April precipitation



• Mix of conditions.

Temperature trend - last 30 days

Departure from Normal Temperature (F) 4/15/2019 - 5/14/2019

-8 -4 6 8 -10-6 -2 0 2 10 NOAA Regional Climate Centers

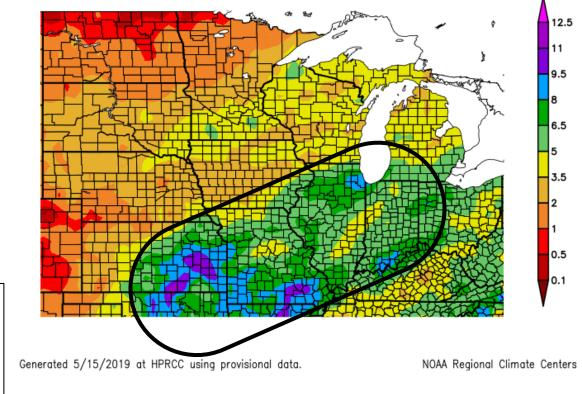
Generated 5/15/2019 at HPRCC using provisional data.

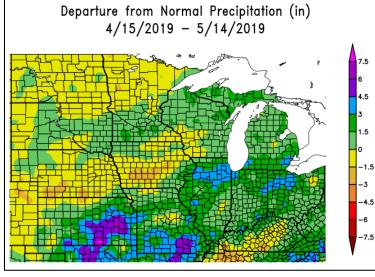
Mostly cooler than normal by a few degrees.

Precipitation trend - last 30 days

Precipitation (in) 4/15/2019 - 5/14/2019

Wet in the southeast, 'dry' in the northwest.



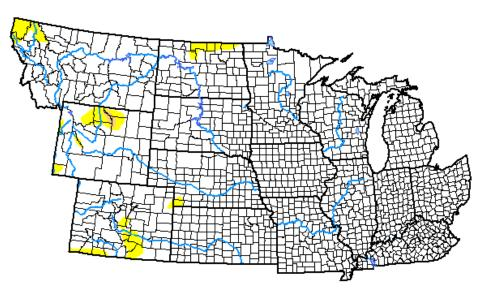


Current Drought Monitor

U.S. Drought Monitor NWS Central Region

Historically low coverage.

- Small pocket of drought in NC Wyoming.
- Only a couple pockets of abnormal dryness.



May 14, 2019 (Released Thursday, May. 16, 2019) Valid 8 a.m. EDT

Drought Conditions (Percent Area)

	None	D0-D4	D1-D4	D2-D4	D3-D4	D4
Current	96.65	3.35	0. 15	0.00	0.00	0.00
Last Week 05-07-2019	95.95	4.05	0.20	0.00	0.00	0.00
3 Month s Ago 02-12-2019	82.98	17.02	7.59	3.58	1.97	0.01
Start of Calendar Year 01-01-2019	85.98	14.02	8.17	5.23	2.44	1.01
Start of Water Year 09-25-2018	64.00	36.00	17.93	9.15	5.03	1.49
One Year Ago 05-15-2018	62.48	37.52	18.45	<mark>8.5</mark> 3	4.33	1.03





The Drought Monitor focuses on broad-scale conditions. Local conditions may vary. See accompanying text summary for forecast statements.

Author:

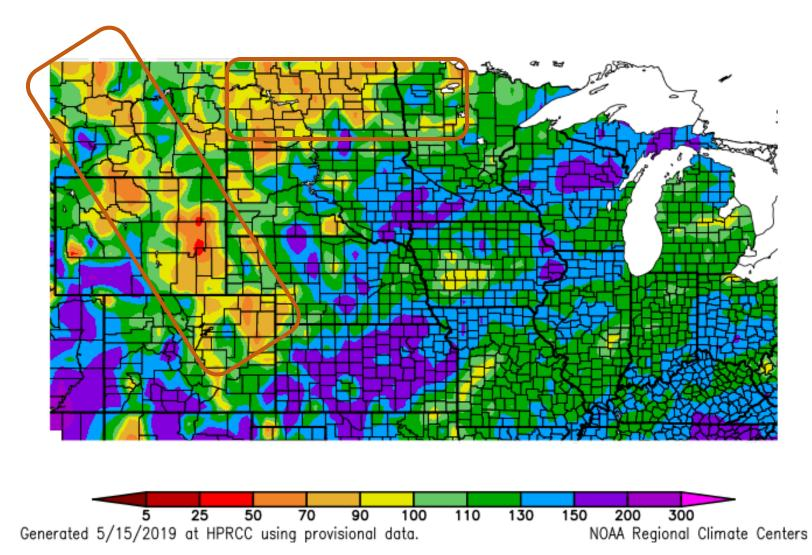
Curtis Riganti National Drought Mitigation Center



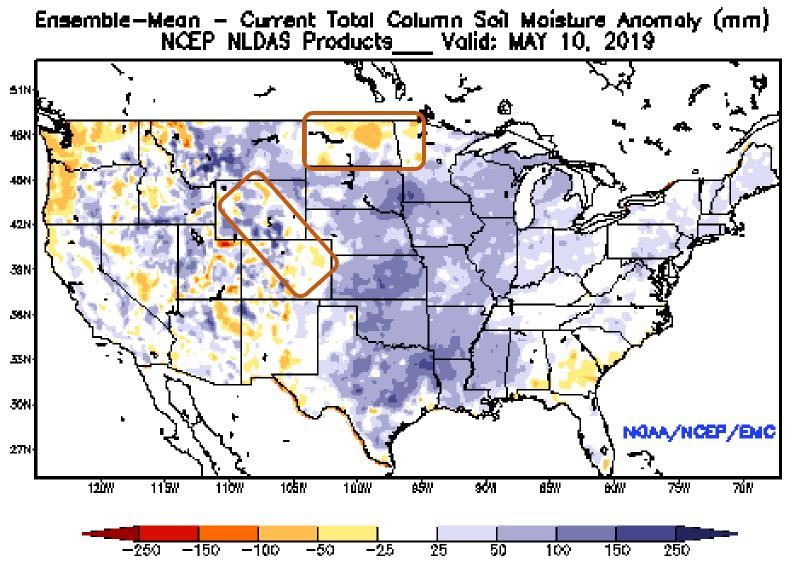
droughtmonitor.unl.edu

Precipitation trend – Oct - present

Percent of Normal Precipitation (%) 10/1/2018 - 5/14/2019

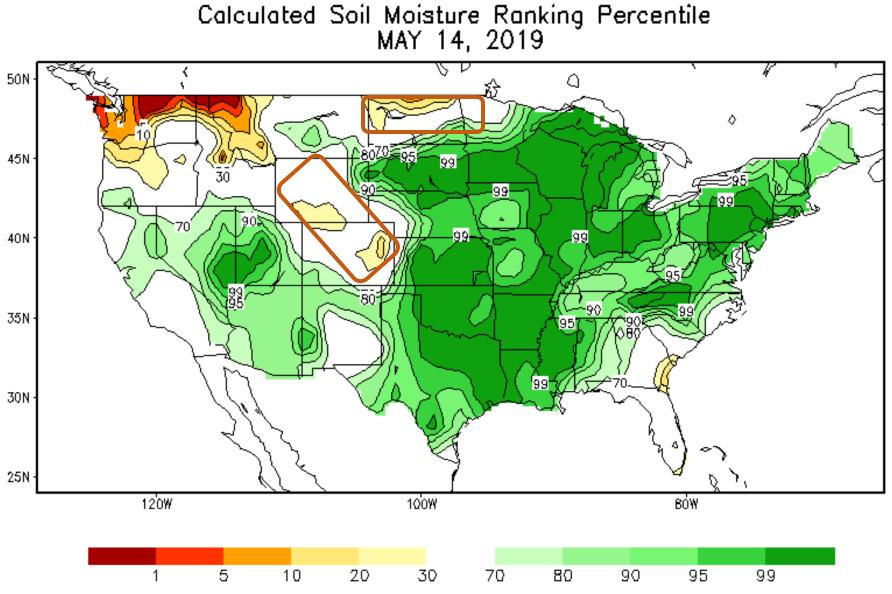


Soil water conditions



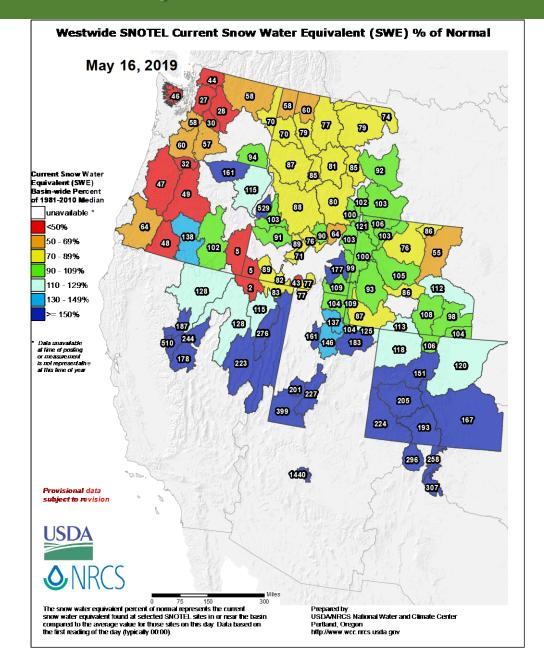
http://www.emc.ncep.noaa.gov/mmb/nldas/drought/

Soil water conditions

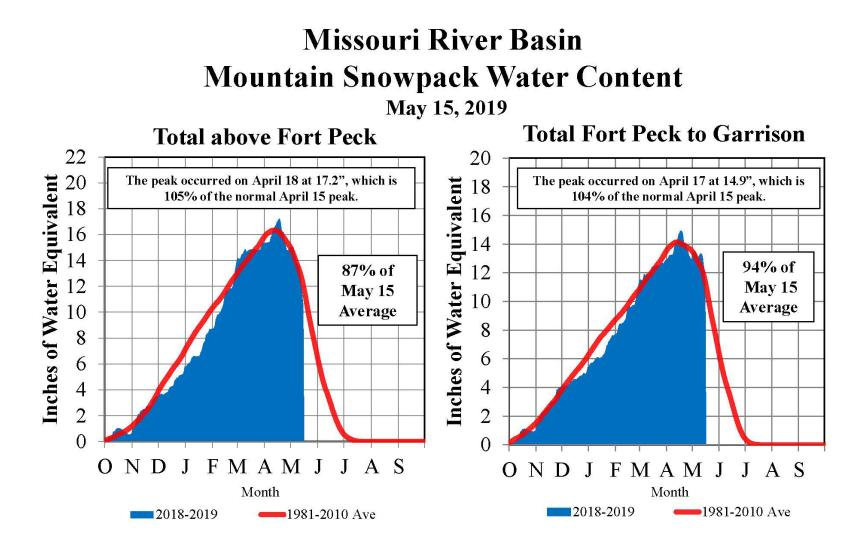


http://www.cpc.ncep.noaa.gov/products/Soilmst_Monitoring/US /Soilmst/Soilmst.shtml#

Snowpack conditions



Mountain snowpack

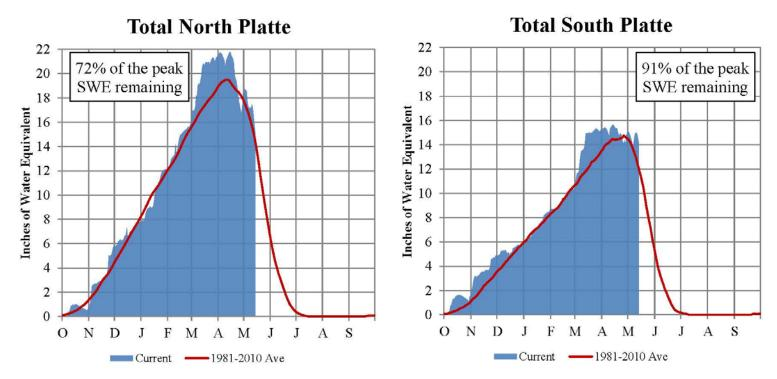


The Missouri River Basin mountain snowpack normally peaks near April 15.

Mountain snowpack

Platte River Basin - Mountain Snowpack Water Content Water Year 2018-2019

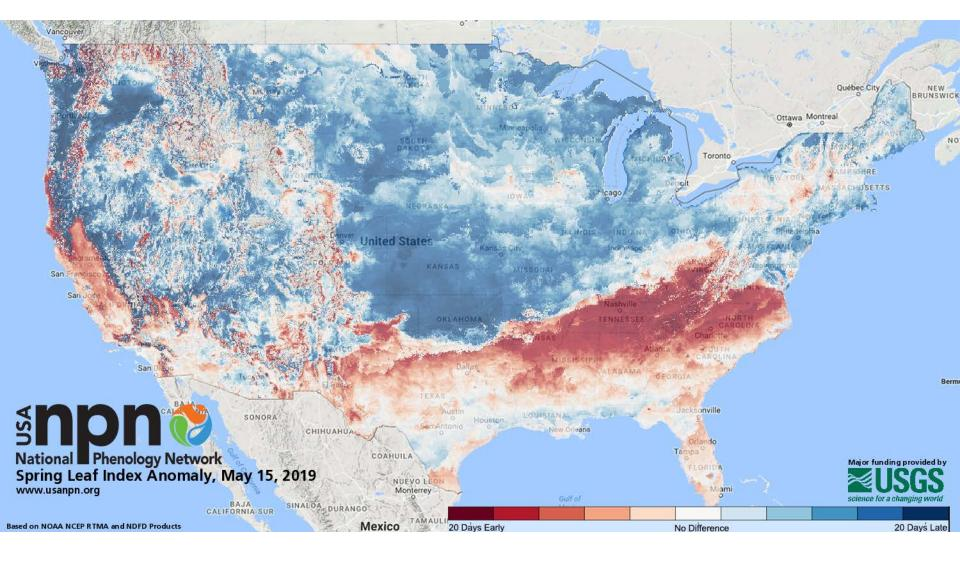
May 15, 2019



The North and South Platte River Basin mountain snowpacks normally peak near April 15 and the end of April, respectively. As of May 14, 2019, the mountain snowpack SWE in the "Total North Platte" reach peaked at 21.8" and currently has 72% of the peak SWE remaining. The mountain snowpack SWE in the "Total South Platte" reach peaked at 15.7" and currently has 91% of the peak SWE remaining.

Spring has sprung

• Leaf out was a few weeks later than average.



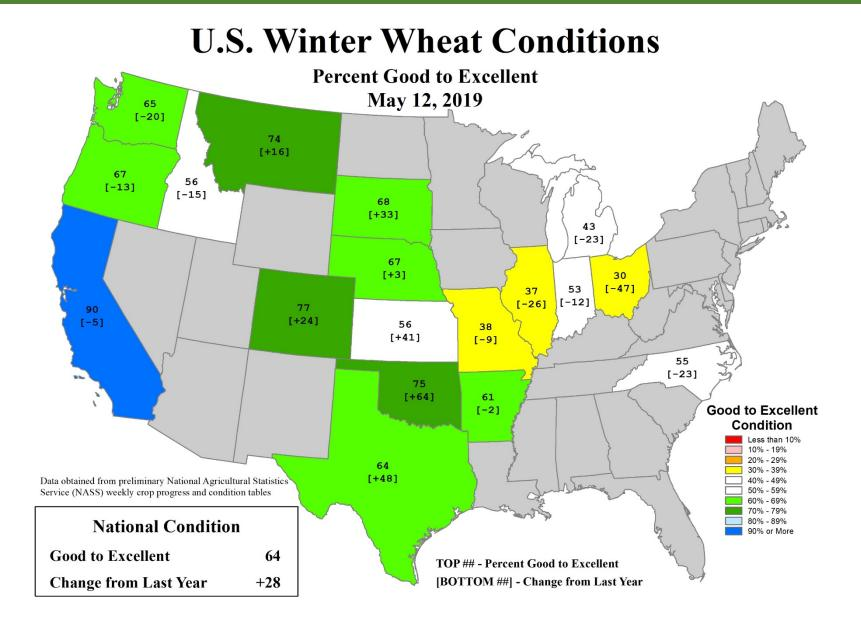
Impact highlights

- It's wet.
- It's really wet in a lot of places.
- Flooding remains a concern going forward.

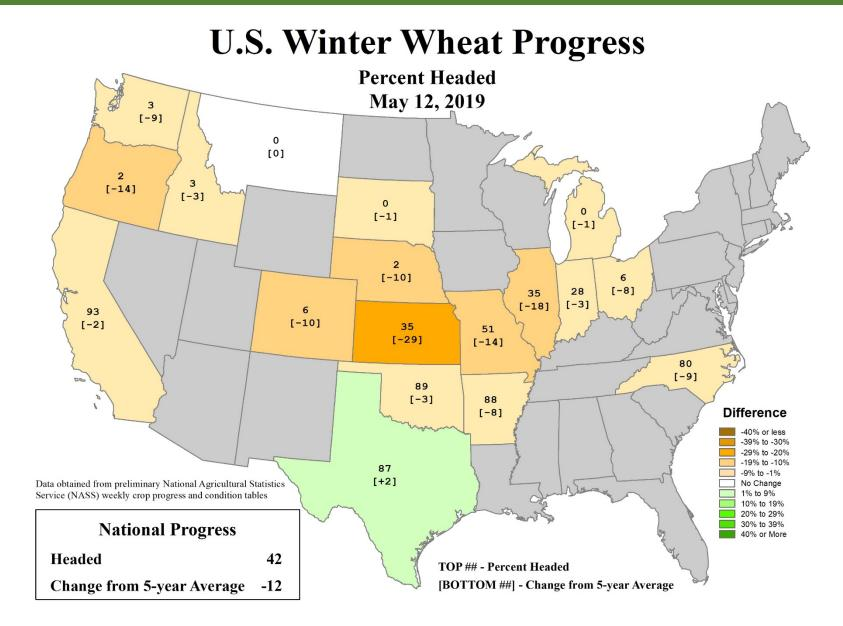


- Lake levels are high (MN, Great Lakes).
- Planting is delayed. Prevent plant is being discussed.
- Issues with low forage quantity and quality around the region.

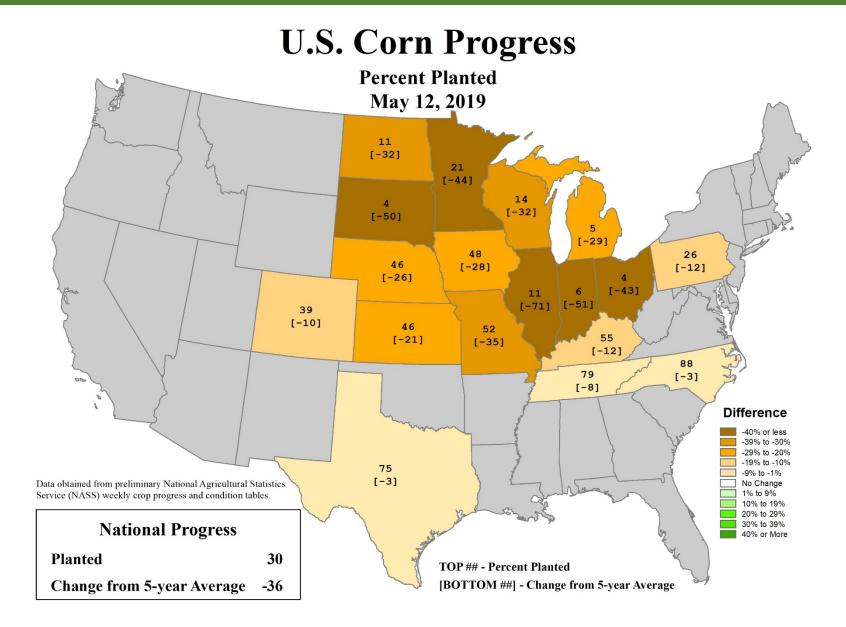
Winter Wheat condition



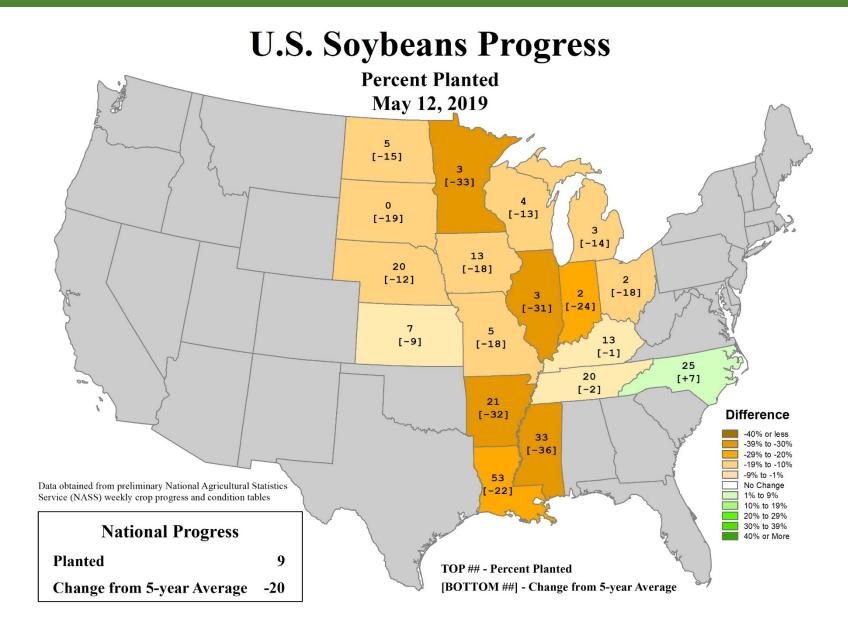
Winter Wheat progress



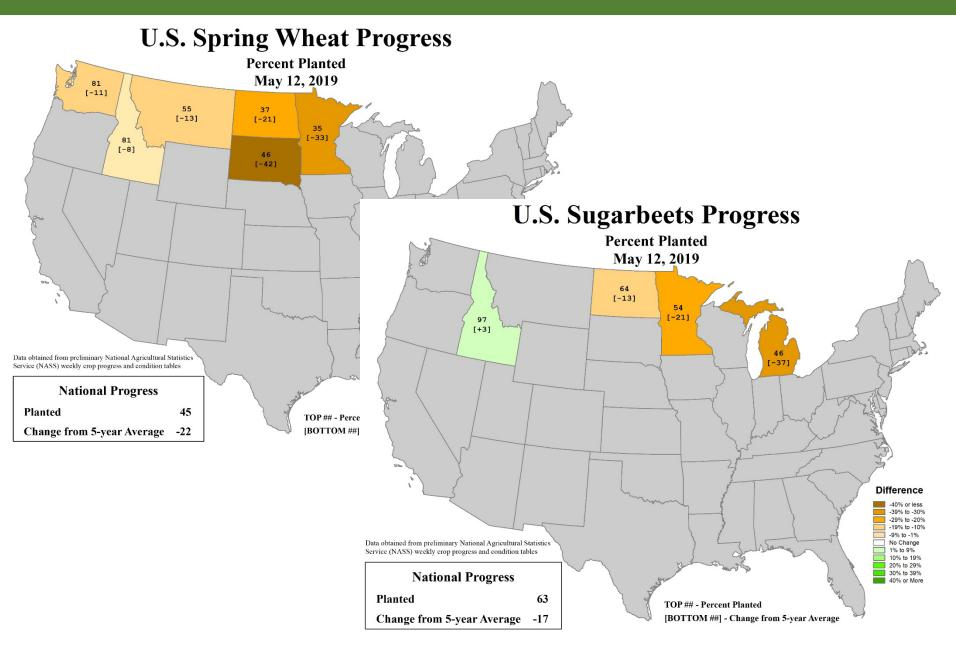
Planting progress – corn



Planting progress – soybean

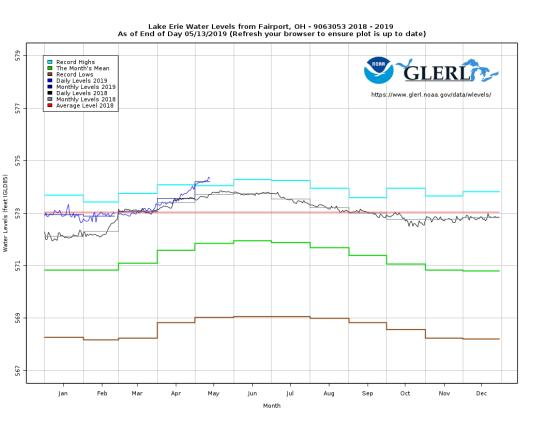


Planting progress



Impacts around the region

Great Lakes levels are above/near record high Impacts → increased flooding, erosion.



MILLER FERRY BOAT LINE/BILLY MARKET



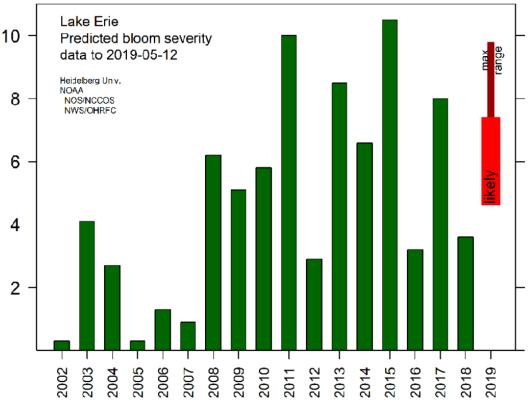


Impacts around the region

4

Harmful algal bloom

Heavy spring rains and large phosphorus loads projected to cause harmful algal bloom for Lake Erie.





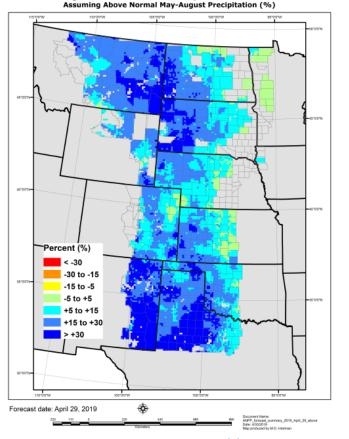
True color image taken May 14, 2019.

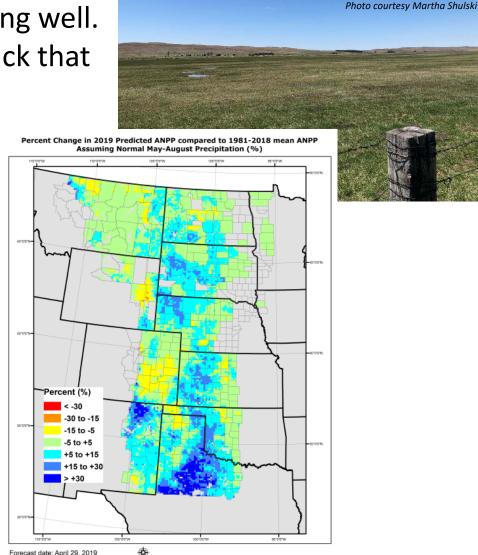
https://nccospublicstor.blob.core.windows.net/hab-data/bulletins/lake-erie/2019/

Impact highlights – the silver linings

- Grass production generally going well.
- Good Rocky Mountain snowpack that is filling reservoirs.

Percent Change in 2019 Predicted ANPP compared to 1981-2018 mean ANPP



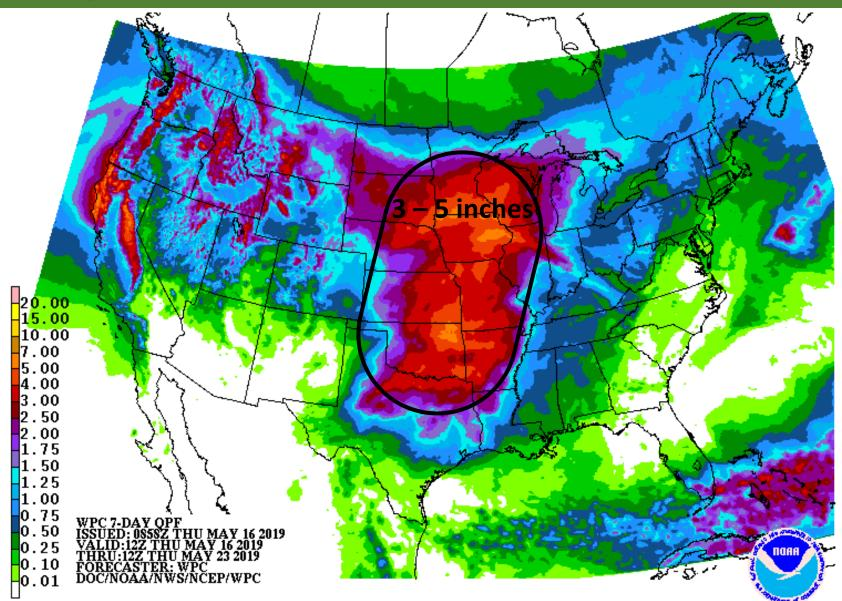


ary 2019 April 29 avg

Central Nebraska

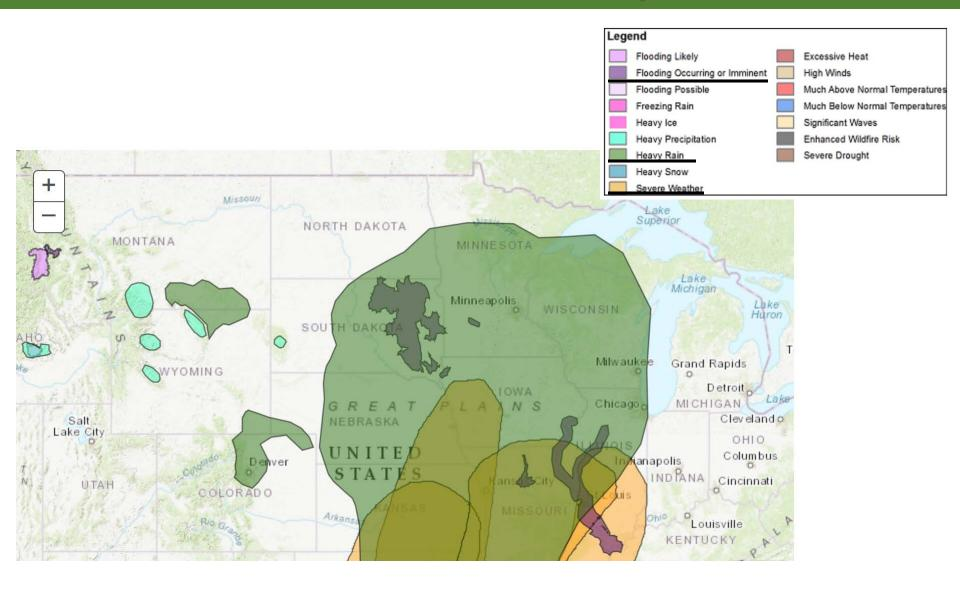
http://grasscast.agsci.colostate.edu/

Precipitation forecast for the next week



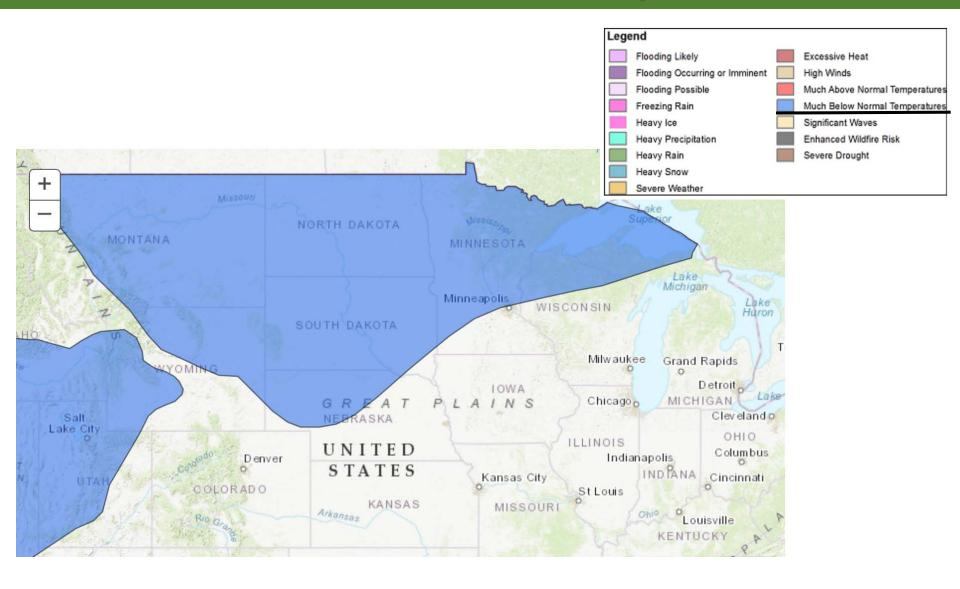
http://www.wpc.ncep.noaa.gov/qpf/day1-7.shtml

Hazards outlook, May 18-22



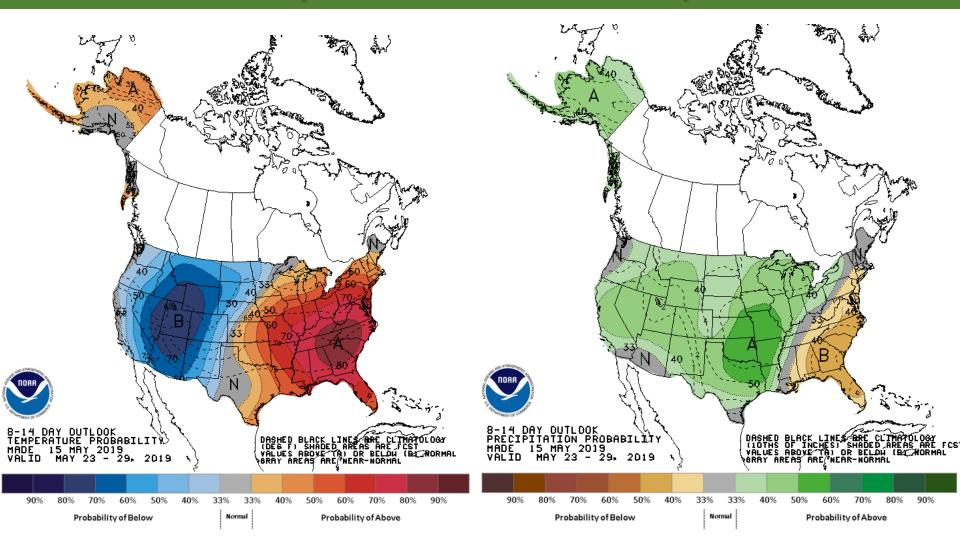
https://www.wpc.ncep.noaa.gov/threats/threats.php

Hazards outlook, May 18-22



https://www.wpc.ncep.noaa.gov/threats/threats.php

8-14 Day outlook for May 23-29



Temperature

Precipitation

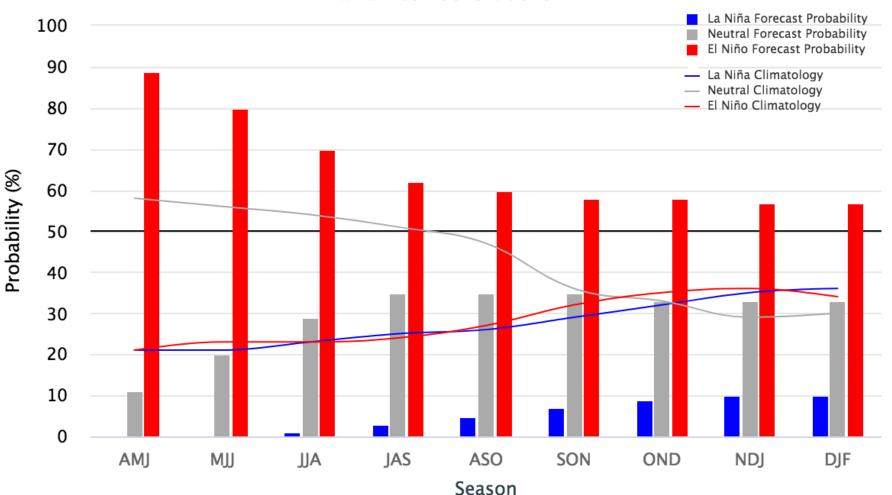
http://www.cpc.ncep.noaa.gov/

El Niño

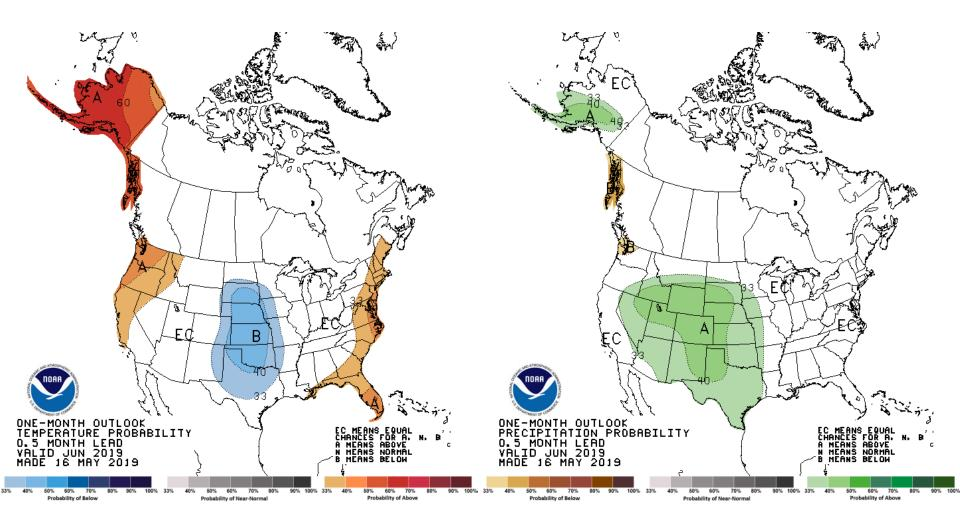
• El Niño is most likely to continue through winter.

Early-May 2019 CPC/IRI Official Probabilistic ENSO Forecasts

ENSO state based on NINO3.4 SST Anomaly Neutral ENSO: -0.5 °C to 0.5 °C



June outlook

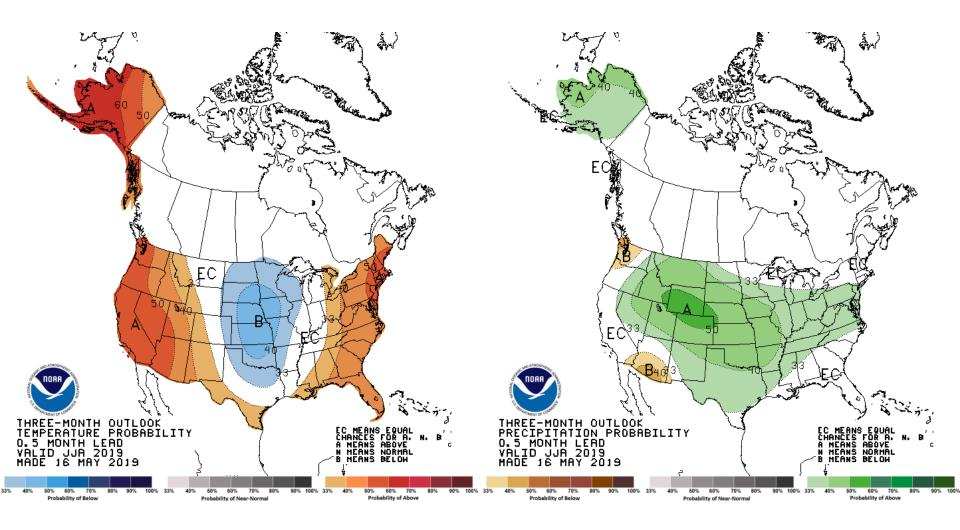


Temperature

Precipitation

http://www.cpc.ncep.noaa.gov/

Jun-Jul-Aug outlook

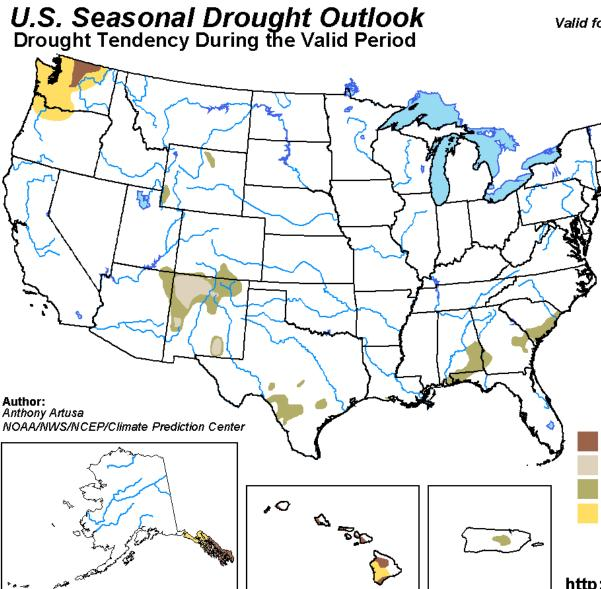


Temperature

Precipitation

http://www.cpc.ncep.noaa.gov/

Drought outlook



Valid for April 18 - July 31, 2019 Released April 18

> Depicts large-scale trends based on subjectively derived probabilities guided by short- and long-range statistical and dynamical forecasts. Use caution for applications that can be affected by short lived events. "Ongoing" drought areas are based on the U.S. Drought Monitor areas (intensities of D1 to D4).

NOTE: The tan areas imply at least a 1-category improvement in the Drought Monitor intensity levels by the end of the period, although drought will remain. The green areas imply drought removal by the end of the period (D0 or none).

Drought persists

Drought remains but improves

Drought removal likely

Drought development likely



http://go.usa.gov/3eZ73

Summary

- Planting and development is well behind schedule for all crops.
- Missouri River Basin runoff in upper reaches predicted to be third highest in 120 years.
- Short and long-term outlook are not favorable for alleviating the current agricultural and hydrological impacts.
 - Significant precipitation is expected in the upcoming week and will fall on wet/saturated soils.
 - Likelihood for cooler, wetter summer and possible impacts to late planted crops, prevent plant scenario, seed adjustments.

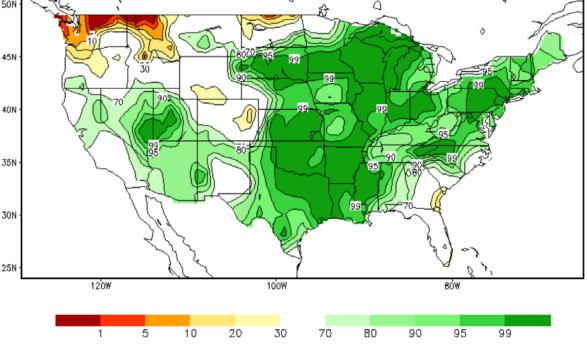


Current Soil Conditions As of late May 15th



- Much of the region is in the top 1-10 percent rank
- <u>This makes the region</u> <u>vulnerable to future</u> <u>heavy rainfall and runoff</u> <u>conditions</u>
- Studies indicate rainfall recycling plays an important role in the warm season. This is where rainfall evaporates and re-rains on itself

Calculated Soil Moisture Ranking Percentile MAY 14, 2019



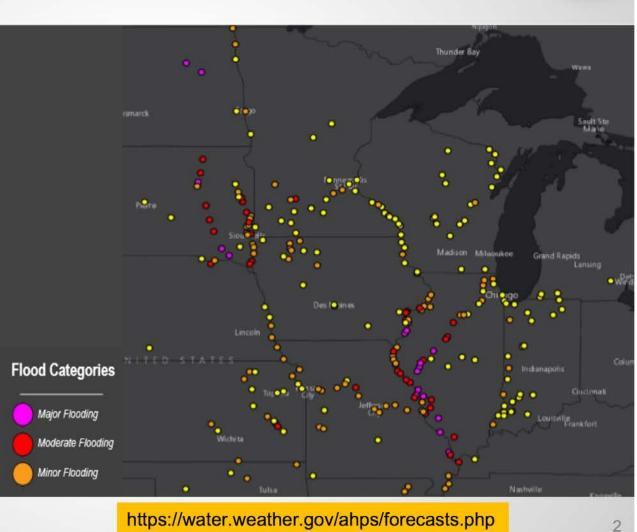
https://www.cpc.ncep.noaa.gov/products/Soilmst_Monitoring/US/Soilmst/Soilmst.shtml#



Current Flood Forecasts As of late May 15th



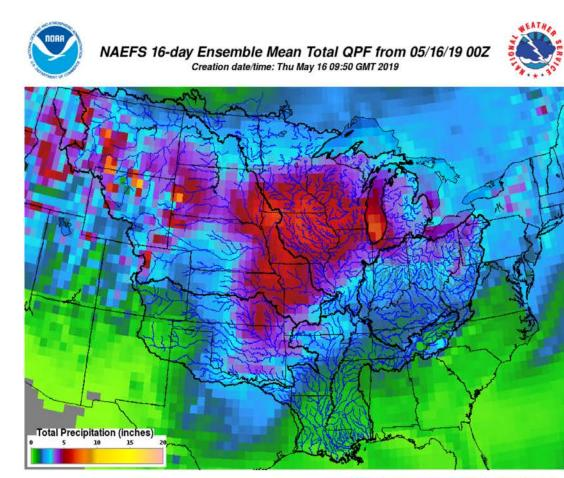
- Moderate to Major flooding lingers in parts of the Big Sioux and James Rivers in South Dakota of the Missouri Basin
- Moderate to Major flooding lingers in parts of the Mississippi River from the Quad Cities and below. This also includes parts of the Illinois River
- Elsewhere, some minor to isolated minor flooding





Midwest Heavy Rain Risk Outlook





16-Day Rainfall Outlook calls for heavy rain potential in parts of Missouri, upper Mississippi River basins and Great Lakes

Areas in red are above 5 inches of rain over the next 16-days. Normal is 1.5-2.5 inches in this timeframe

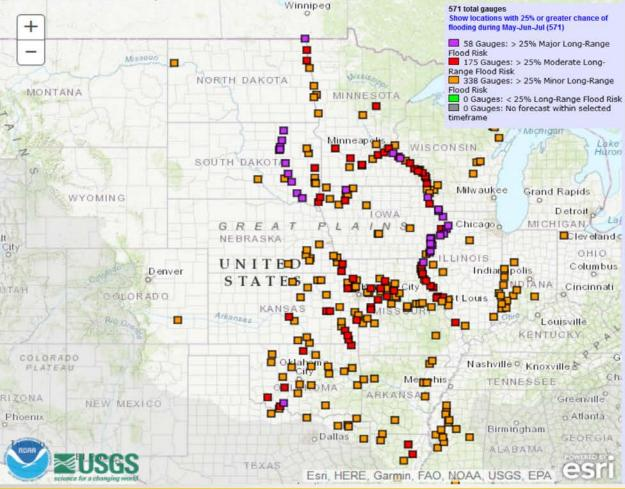
https://www.weather.gov/images/ohrfc/dynamic/NAEFS16.apcp.mean.total.png

For individual location specifics visit https://water.weather.gov

Midwest Long-Range Flood Risk Outlook



50% or Greater Chance of Flooding - Valid through July 2019



Future Rainfall will likely create renewed flooding in parts of the Missouri, Mississippi and western Ohio River drainage systems in the coming weeks.

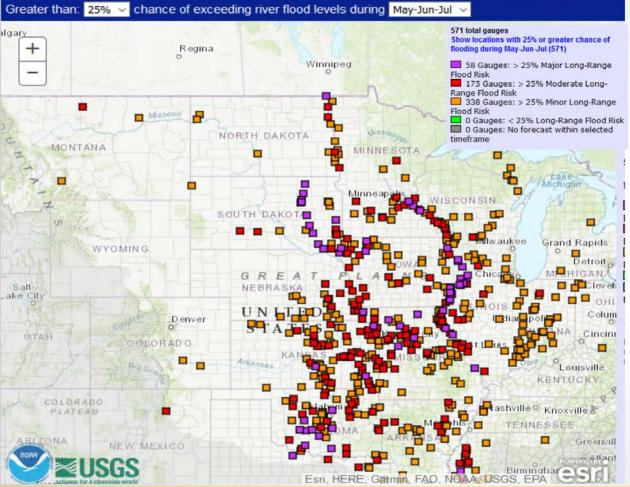
This map shows general areas with at least a 50% chance of different flood levels

https://water.weather.gov/ahps/region_long_range.php?rfc=mvrfc&percent=50

Midwest Long-Range Flood Risk Outlook



25% or Greater Chance of Flooding - Valid through July 2019



https://water.weather.gov/ahps/region_long_range.php?rfc=mvrfc&percent=50

Future Rainfall will likely create renewed flooding in parts of the Missouri, Mississippi and western Ohio River drainage systems in the coming weeks.

This map shows general areas with at least a 25% chance of different flood levels





Due to current <u>very</u> wet and/or high water content conditions, the region is vulnerable to future storm systems and temperature rapid warm ups.

- Flooding has been receding in most areas
- The active weather pattern will renew in the coming days and week and this could lead to more flooding in parts of the Missouri, Mississippi and western Ohio River systems
- There is at least a 50% chance of renewed flooding in parts of the Missouri and upper Mississippi into western Ohio River basins
- There is at least a 25% chance of significant flooding in parts of the Missouri and upper Mississippi basins
- PLEASE MONITOR FUTURE FORECASTS AND OUTLOOKS
- NOAA/National Weather Service will continue to monitor the flood risk.



NWS RFC Contact Information





- OHRFC Ohio River <u>James.Noel@noaa.gov</u>
- NCRFC Upper Mississippi River/ Red of North Corey.Loveland@noaa.gov
- MBRFC Missouri River Kevin.Low@noaa.gov
- ABRFC Arkansas/Red River James.Paul@noaa.gov
- LMRFC Lower Mississippi River <u>Jeffrey.Graschel@noaa.gov</u>

Long-Range River Outlook can be found at:

http://water.weather.gov/ahps/region_long_range.php?rfc=mvrfc&percent=50

Real-time AHPS River Forecasts are at:

http://water.weather.gov/ahps/forecasts.php



http://www.weather.gov



Further information - Partners

- Today's Recorded Presentations and :
- http://mrcc.isws.illinois.edu/webinars.htm
- <u>http://www.hprcc.unl.edu</u>
- NOAA's National Centers for Environmental Information: <u>https://www.ncdc.noaa.gov/news/national-centers-environmental-information</u>
- Monthly climate reports (U.S. & Global): <u>www.ncdc.noaa.gov/sotc/</u>
- NOAA's Climate Prediction Center: <u>www.cpc.ncep.noaa.gov</u>
- Current Weather Forecasts: <u>www.weather.gov</u>
- Climate Portal: <u>www.climate.gov</u>
- U.S. Drought Portal: <u>www.drought.gov</u>
- National Drought Mitigation Center: http://drought.unl.edu/
- State climatologists
 - <u>http://www.stateclimate.org</u>
- Regional climate centers
 - <u>http://mrcc.isws.illinois.edu</u>
 - <u>http://www.hprcc.unl.edu</u>

Thank you and Questions?

- Questions:
 - Climate:
 - Martha Shulski: <u>mshulski3@unl.edu</u>, 402-472-6711
 - Dennis Todey: <u>Dennis.Todey@ars.usda.gov</u>, 515-294-2013
 - Doug Kluck: <u>doug.kluck@noaa.gov</u>, 816-994-3008
 - Mike Timlin: <u>mtimlin@illinois.edu</u>; 217-333-8506
 - Natalie Umphlett: numphlett2@unl.edu ; 402 472-6764
 - Brian Fuchs: <u>bfuchs2@unl.edu</u> 402 472-6775
 - Weather:
 - <u>crhroc@noaa.gov</u>