Midwest and Great Plains Climate-Drought Outlook 17 March 2016

Dr. Dennis Todey State Climatologist South Dakota State Univ. dennis.todey@sdstate.edu 605-688-5678







Photo taken Feb 19

Virga near Huron SD – Author Photo



General Information

Providing climate services to the Central Region

- * Collaboration Activity Between:
 - * State Climatologists
 - Doug Kluck (NOAA)
 - * American Association of State Climatologists
 - * Midwest and High Plains Regional Climate Centers
 - * National Drought Mitigation Center/USDA
- * Next Regular Climate/Drought Outlook Webinar
 - * Apr. 21, 2016 (1 PM CDT) Pat Guinan
- * Access to Future Climate Webinars and Information
- * http://www.drought.gov/drought/content/regionalprograms/regional-drought-webinars
- * http://mrcc.isws.illinois.edu/webinars.htm
- * http://www.hprcc.unl.edu/webinars.php
- Open for questions at the end

Agenda


* Current Conditions

* Impacts

- * Ag
- * Hort
- * Fire
- * Water

* Outlooks

- * El Niño to La Niña
- * Spring and Summer





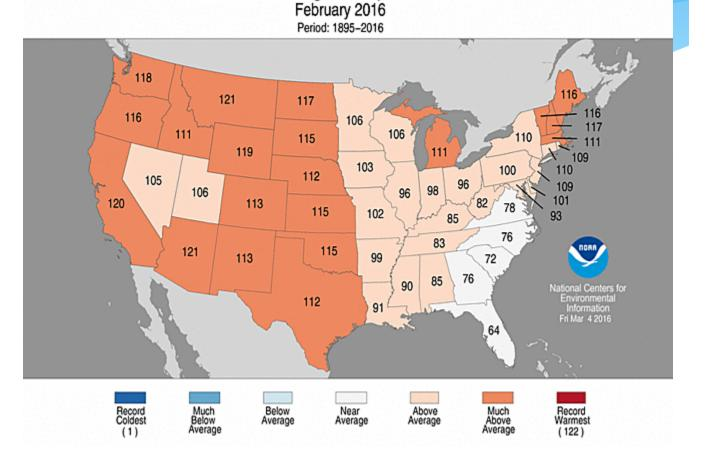
Magnolia Tree Outside Hardin Hall East Campus, UNL March 14, 2016

Magnolia Tree Outside Hardin Hall East Campus, UNL April 5, 2011

Review/Current Conditions

February Temperature Recap

Warm across the US – warmer in the western areas.



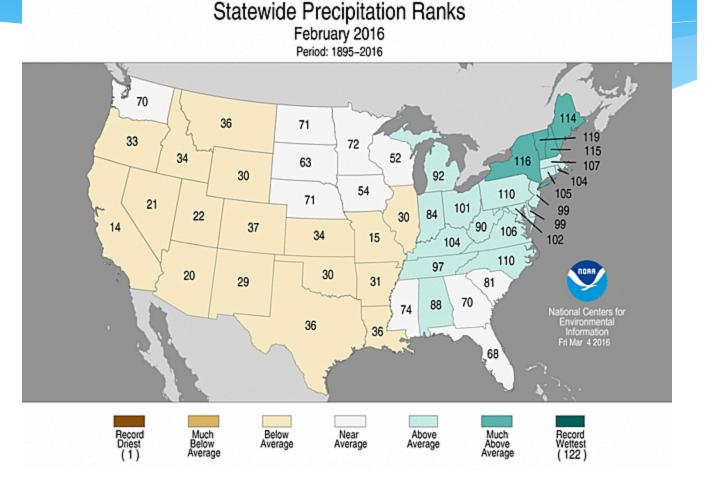
Statewide Average Temperature Ranks

http://www.ncdc.noaa.gov/temp-and-precip/us-maps/

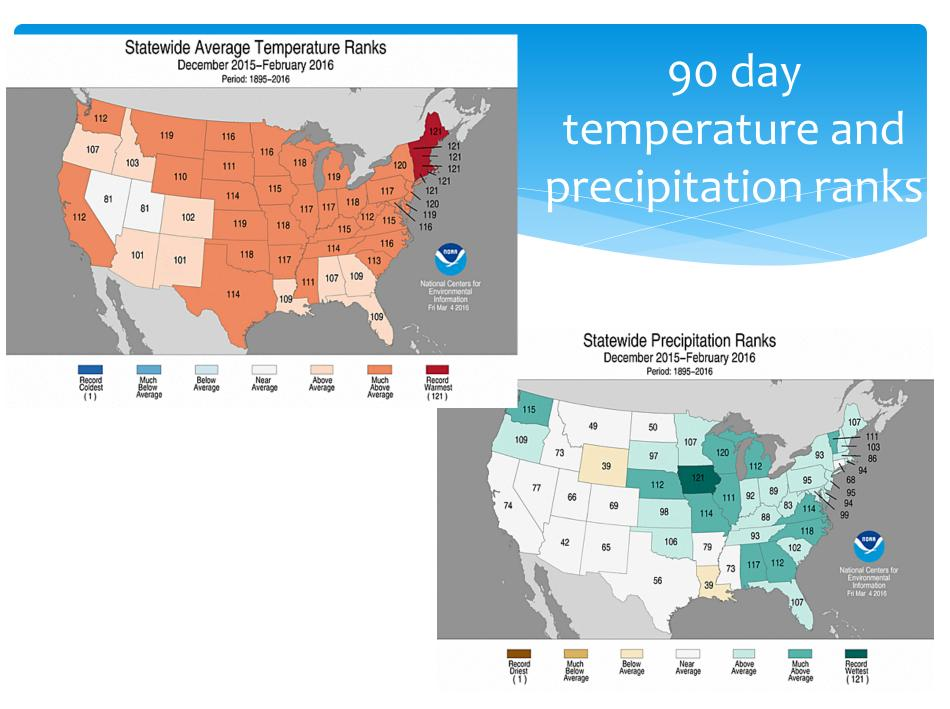
February Precipitation Recap

Wettest in the eastern part of the region

Moderate conditions north central



http://www.ncdc.noaa.gov/temp-and-precip/us-maps/

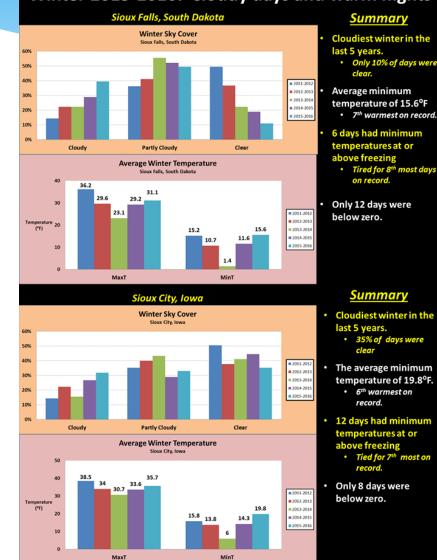


Winter cloudiness – temperature impact

Winter temps –lows ranked higher than highs in 121 year rankings

Part of the issue – cloudiness Keeps warmer at and less warming in the day

Sioux Falls only 10% clear days – least in last 5 years



Winter 2015-2016: Cloudy days and warm nights

Graphic courtesy NWS – Sioux Falls

Most recent 30 and 90-day precipitation

Percent of Normal Precipitation (%)12/17/2015 - 3/15/2016

Drying has occurred late winter across much of the plains.

70

90

100

110

70

90

100

110

130

150

200

-300

Regional Climate Centers

50

25

Generated 3/18/2016 at HPRCC using provisional data.

http://www.hprcc.unl.edu/maps/current/

25 50

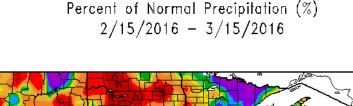
Generated 3/16/2016 at HPRCC using provisional data.

HPRCC – Regional Climate Centers



130

150



200

300

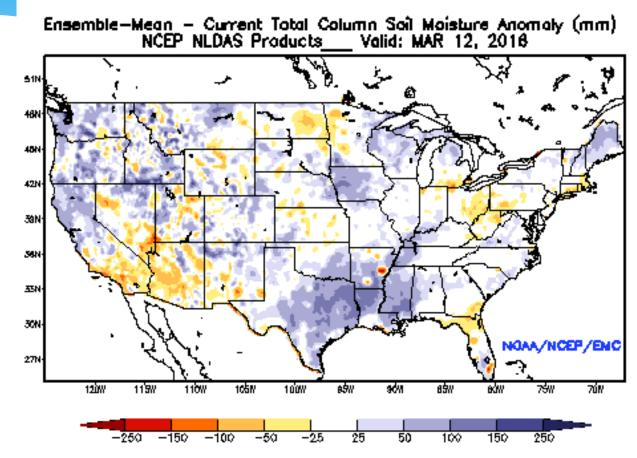
Regional Climate Centers

Soil Moisture

Some dryness showing up in northern plains and spotty other areas.

Still wetness showing in IA

Will it delay planting?

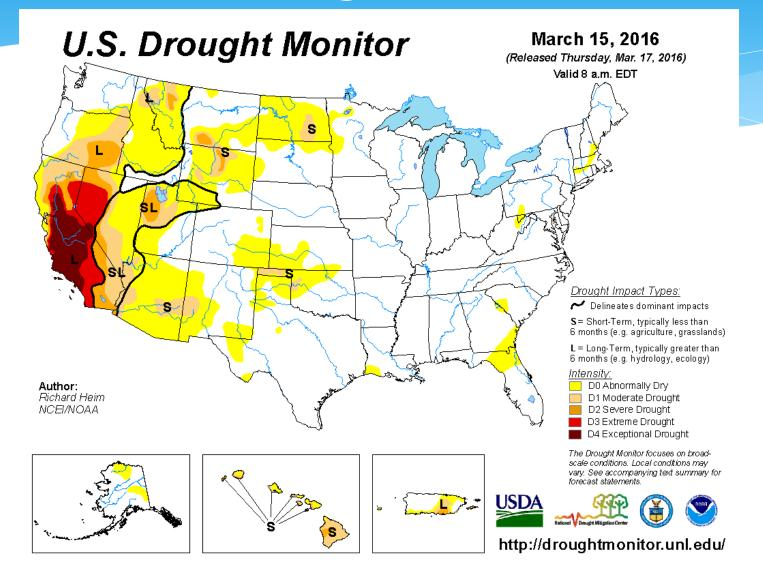


Soil Moisture Anomaly in millimeters



http://www.emc.ncep.noaa.gov/mmb/nldas/drought/

US Drought Monitor



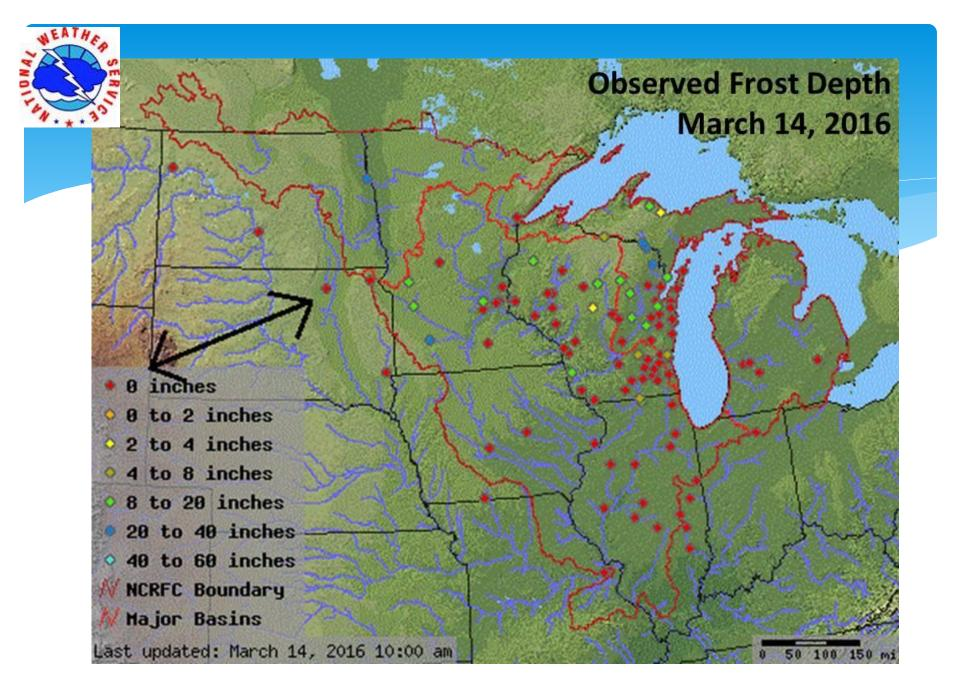
Impacts

Potpourri

- * Very warm early March
- Cheyenne Feb. 20 days of 40 mph or more (tied for most in Feb.)
- Mississippi River and Great Lakes open for shipping early
- * Reduced winter road maintenance IL area.

Impacts

- * Ag
 - Early green-up rangeland winter wheat
 - * Always concern for potential freeze
 - * S KS wheat nearing jointing
 - * Field prep work
 - * Various small grains being planted plains states
- * Environmental
 - * Early dormancy breaks flowers/trees
 - Early bird migration
 - * Pheasant habitat questions
 - Early ice-out on lakes/ponds
 - Early frost out of ground (mixed)



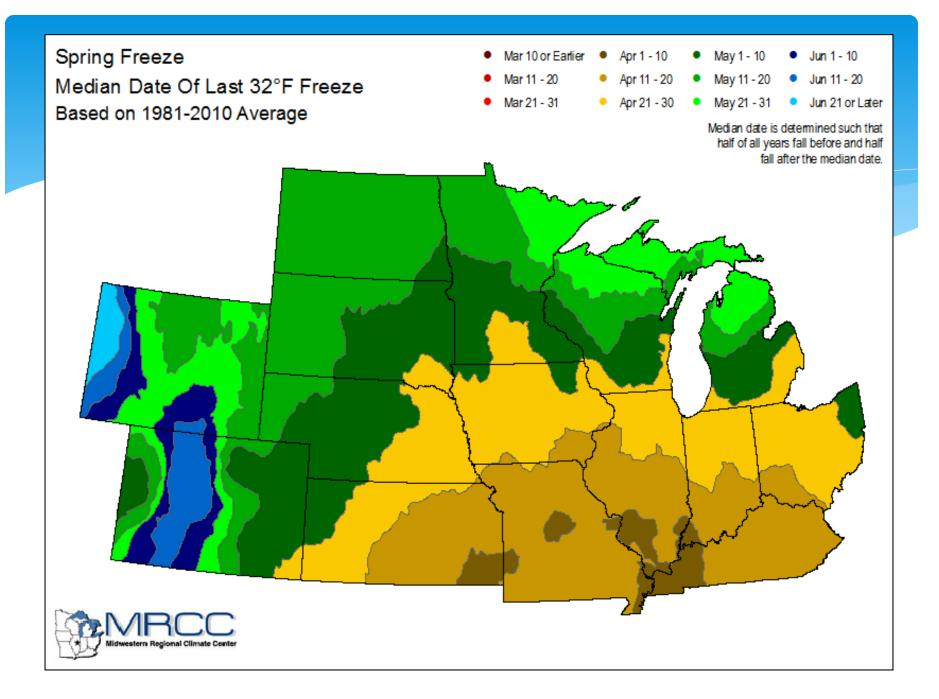
Missouri Vegetation

Report submitted on March 14, 2016 from central Missouri: Michele Warmund, University of MO Horticulture Professor

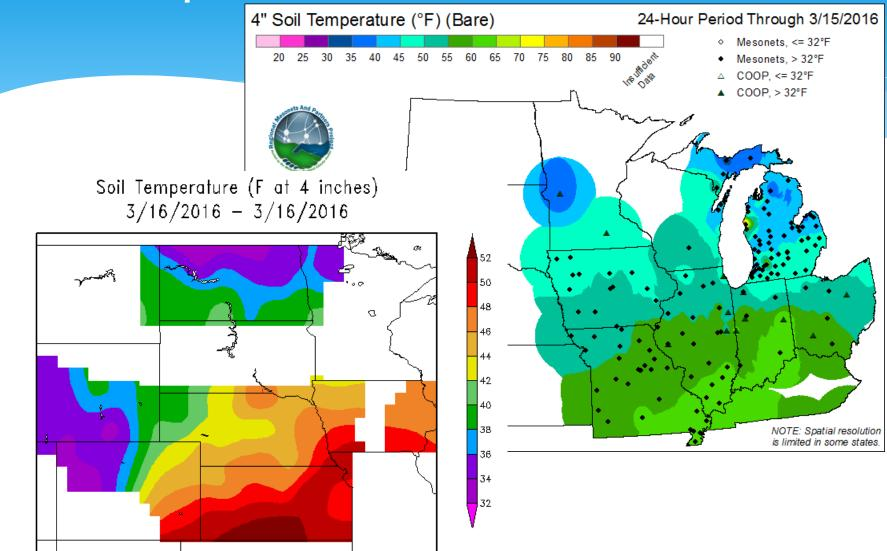
• Cherries are past full bloom at New Franklin, peaches will be in full bloom likely by this weekend, apples likely in 2 weeks.

Report submitted on March 15, 2016 from southwestern Missouri, Greene county: Pat Byers, Extension Horticulture Specialist, Southwest Missouri Region

- Peaches pink to full bloom; 10% bud kill at 25-27F; 90% bud kill at 15-24F
- Apples half inch green to tight cluster; 10% bud kill at 23-27F; 90% bud kill at 15-21F
- Blueberries bud break to early bloom; expected flower bud damage at 20-28F
- Strawberries tight buds in the crown; growers will protect with row covers
- Blackberry green tip, expected bud damage at 15-20F
- Ornamental trees/shrubs in blossom saucer magnolia, other magnolia, flowering pear, flowering plum, forsythia, quince, etc freezing temperatures will impact ornamental value

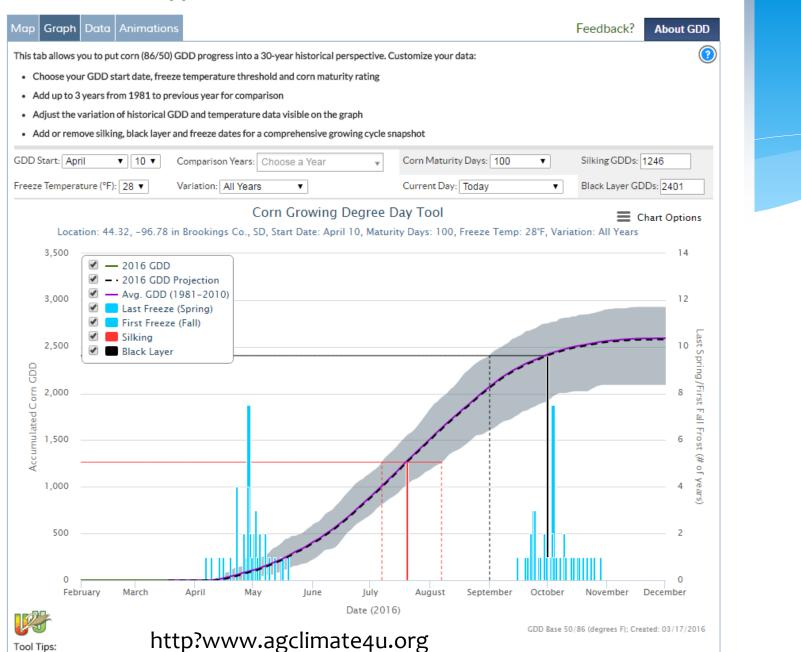


Soil temperatures



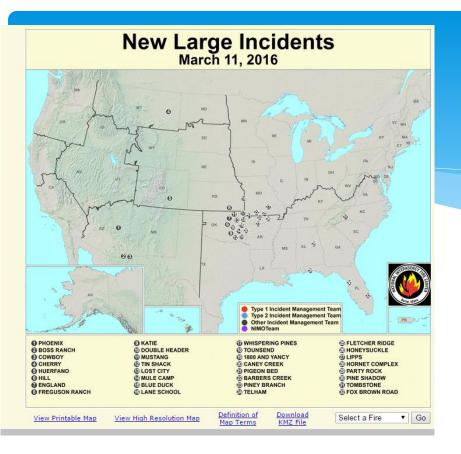
High Plains Regional Climate Center Generated 3/17/2016 using AWDN data.

U2U Decision Support Tools - Corn GDD





Fire



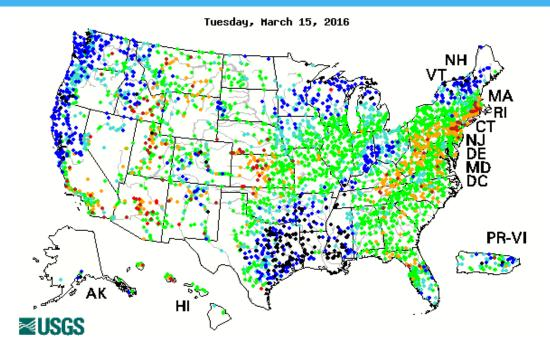
Fire Activity

- Fewer big events
- Numerous smaller events
- * Some burn bans
- * Not uncommon this time of year.
 - * Lack green-up
 - * High T
 - * Low RH
 - * Winds.....

USDA Forest Service http://activefiremaps.fs.fed.us/current.php Impacts

Missouri River/Streams

7-Day Average Streamflow



Choose a data retrieval option and select a location on the map ○ List of all stations in state, ③ State map, or ○ Nearest stations

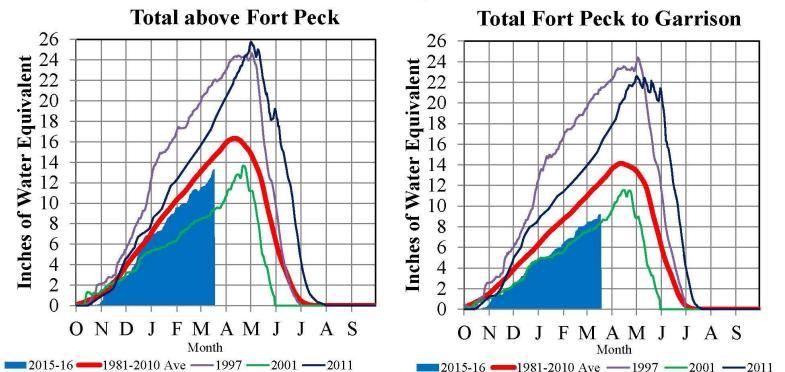
Explanation - Percentile classes						
•		•	•			•
Low	<10	10-24	25-75	76-90	>90	High
	Much below normal	Below	Normal	Above normal	Much above normal	

Wednesday, 16 March 2016 Wetter WI-MN Dry in NE-KS

http://waterwatch.usgs.gov/index.php?id=pa07d

Missouri River Basin – Mountain Snowpack Water Content 2015-2016 with comparison plots from 1997*, 2001*, and 2011

March 17, 2016



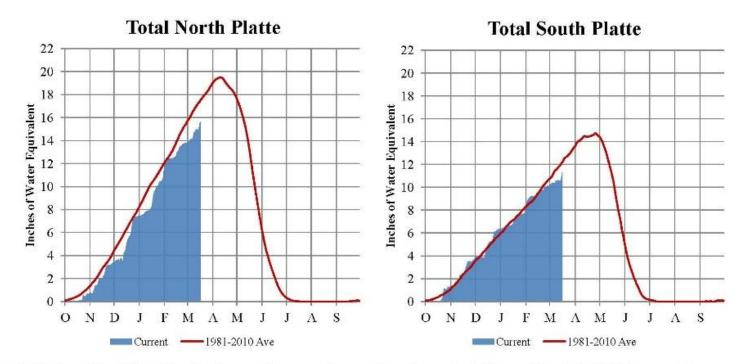
The Missouri River Basin mountain snowpack normally peaks near April 15. By March 15, normally 87% of the peak has accumulated. On March 10, 2016 the mountain Snow Water Equivalent (SWE) in the "Total above Fort Peck" reach is currently 13.3", 92% of average. The mountain SWE in the "Total Fort Peck to Garrison" reach is currently 9.2", 74% of average.

*Generally considered the high and low year of the last 20-year period.

Provisional data. Subject to revision.

Platte River Basin - Mountain Snowpack Water Content Water Year 2015-2016

3/17/2016



The North and South Platte River Basin mountain snowpacks normally peak near April 15. As of March 16, 2016, the mountain snowpack SWE in the "Total North Platte" reach is currently 15.6", 89% of average. The mountain snowpack SWE in the "Total South Platte" reach is currently 11.3", 93% of average.



Outlooks

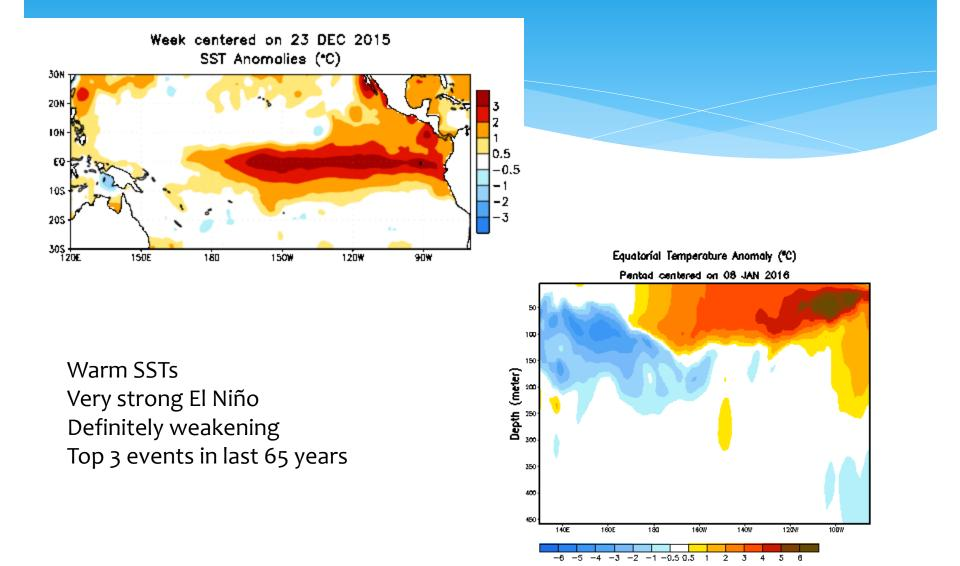
Climate Outlooks

- * El Niño
- * 7-day precipitation forecast
- * 8-14 day outlook
- * April
- * 3 Months (April June)
- * Seasonal Drought Outlooks
- * Summer a look ahead

Impacts

El Niño

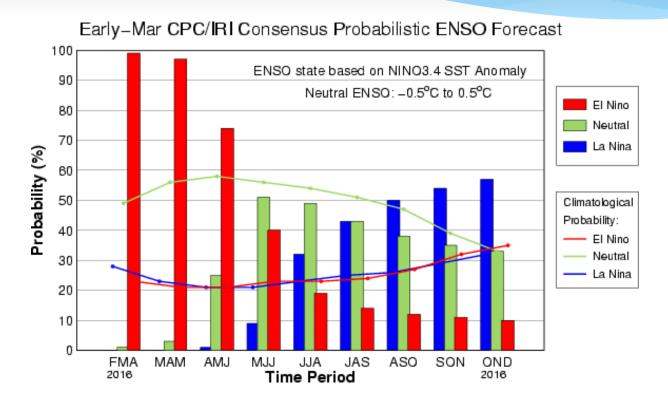
Current El Nino Conditions



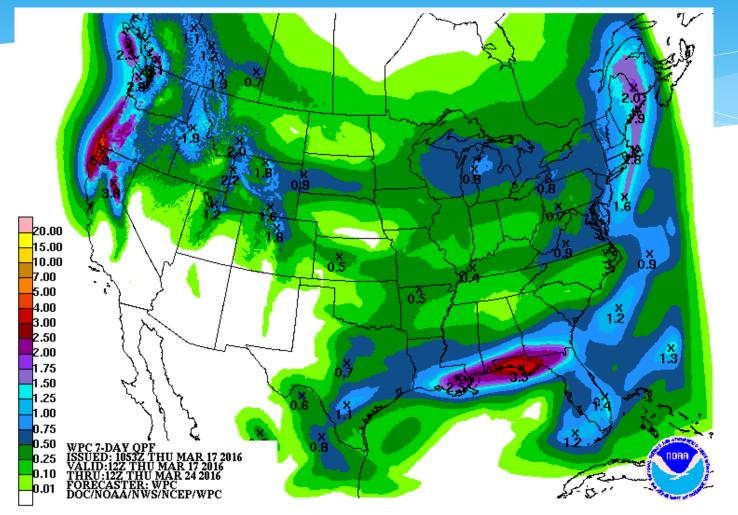
CPC/IRI Probabilistic ENSO Outlook

Updated: Early March 2016

The chance of El Niño gradually decreases into the spring and ENSOneutral is favored by May-June-July (MJJ) 2016. Possible La Nina by fall.

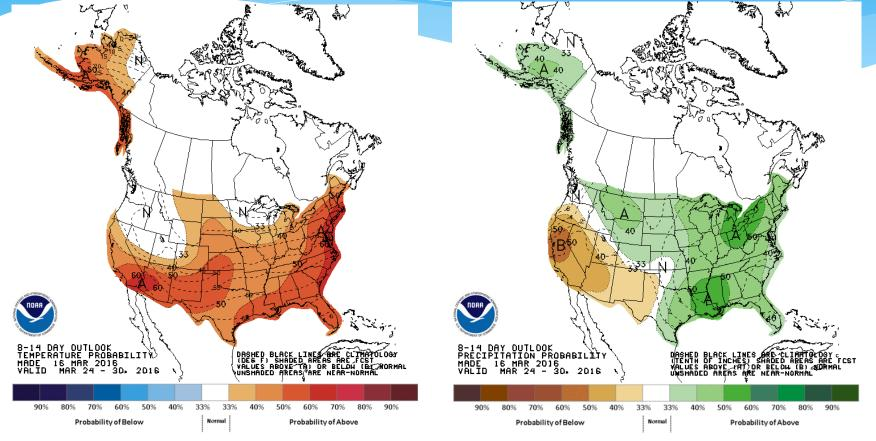


7-day Quantitative Precipitation Forecast Valid: 7 AM Thu 17 Mar- 7 AM Thu 24 Mar



http://www.wpc.ncep.noaa.gov/qpf/day1-7.shtml

Temperature and Precipitation Probabilities for 24 Mar. – 30 Mar. 2016

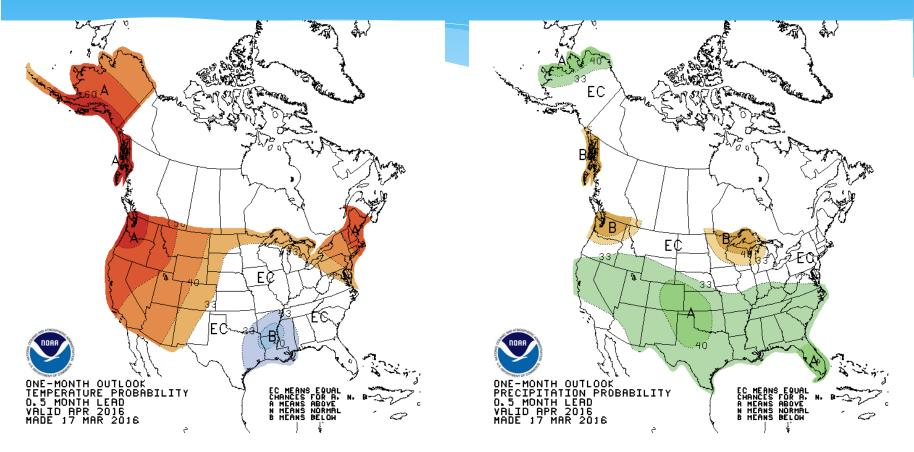


Temperature

Precipitation

http://www.cpc.ncep.noaa.gov/products/predictions/814day/index.php

April Temperature and Precipitation Probabilities

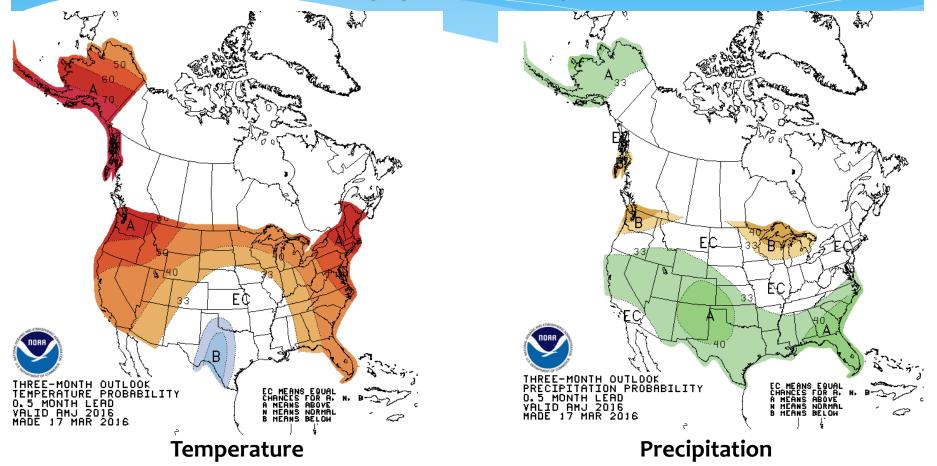


Temperature

Precipitation

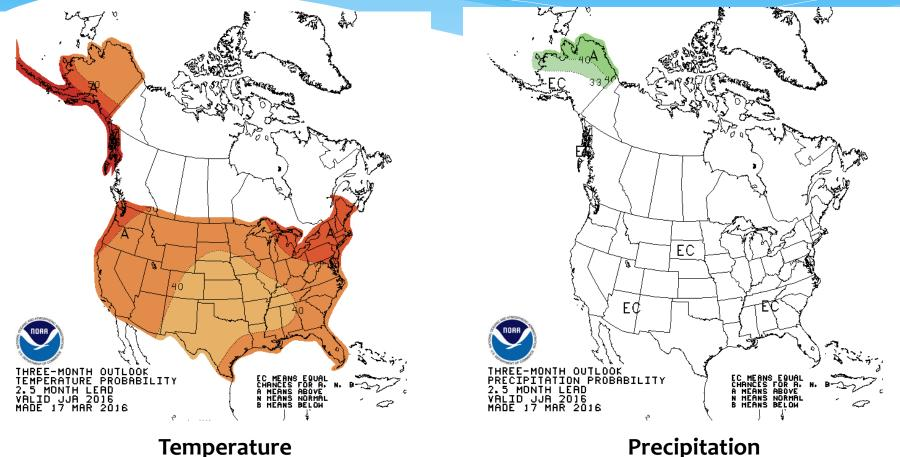
http://www.cpc.ncep.noaa.gov/products/predictions/30day/

3 Month Temperature and Precipitation Probabilities (April – June)



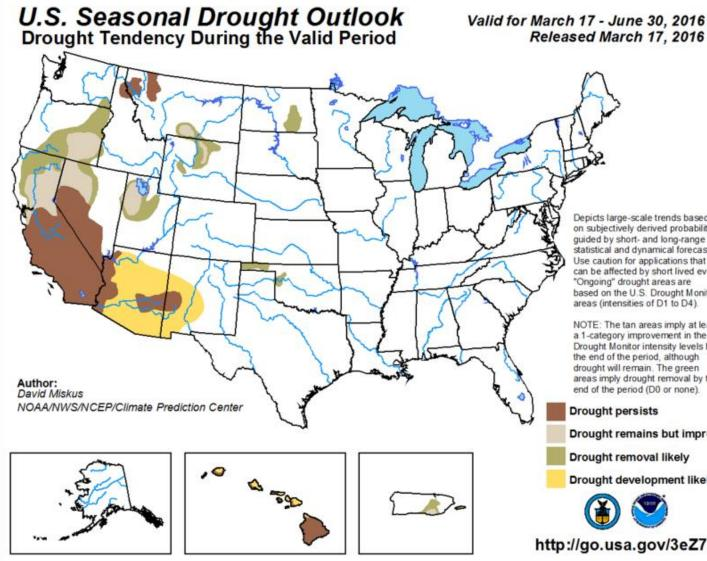
http://www.cpc.ncep.noaa.gov/products/predictions/long_range/seasonal.php?lead=1

3 Month Temperature and Precipitation Probabilities (June – August)



http://www.cpc.ncep.noaa.gov/products/predictions/long_range/seasonal.php?lead=1

Drought Outlook through 30 June



Depicts large-scale trends based on subjectively derived probabilities guided by short- and long-range statistical and dynamical forecasts. Use caution for applications that can be affected by short lived events. "Ongoing" drought areas are based on the U.S. Drought Monitor areas (intensities of D1 to D4).

NOTE: The tan areas imply at least a 1-category improvement in the Drought Monitor intensity levels by the end of the period, although drought will remain. The green areas imply drought removal by the end of the period (D0 or none).

Drought persists

Drought remains but improves

Drought removal likely

Drought development likely



http://go.usa.gov/3eZ73

http://www.cpc.ncep.noaa.gov/products/expert_assessment/season_drought.gif/

Summary - Conditions

- * Warmer nearly everywhere in the winter.
- * More wet earlier and some drier late in the winter
- Early onset of spring potential of freeze issues
- * Allowing early ag activity
- Potential horticulture problem

Summary - Outlooks

- * El Niño advisory. Weakening.
- * Transition out in spring/summer. La Niña by fall?
- * Spring mixed
 - * Warmer likely north
 - * Wetter south
- * Summer
 - * Likely warmer whole region
 - * Precipitation no strong indications

Further Information - Partners

Today's and Past Recorded Presentations and : http://mrcc.isws.illinois.edu/webinars.htm http://www.hprcc.unl.edu

- NOAA's National Climatic Data Center: www.ncdc.noaa.gov
 - Monthly climate reports (U.S. & Global): www.ncdc.noaa.gov/sotc/
- NOAA's Climate Prediction Center: <u>www.cpc.ncep.noaa.gov</u>
- Climate Portal: <u>www.climate.gov</u>
- U.S. Drought Portal: <u>www.drought.gov</u>
- National Drought Mitigation Center: http://drought.unl.edu/
- State climatologists
 - * http://www.stateclimate.org
- Regional climate centers
 - http://mrcc.isws.illinois.edu
 - * http://www.hprcc.unl.edu

Thank You and Questions?

* Questions:

- * Climate:
- * Dennis Todey: dennis.todey@sdstate.edu, 605-688-5141
- * Doug Kluck: doug.kluck@noaa.gov, 816-994-3008
- * Mike Timlin: <u>mtimlin@illinois.edu;</u> 217-333-8506
- * Natalie Umphlett: numphlett2@unl.edu ; 402 472-6764
- * Brian Fuchs: <u>bfuchs2@unl.edu</u> 402 472-6775

* Weather:

* crhroc@noaa.gov