Midwest and Great Plains Climate-Drought Outlook 17 April 2014


Dr. Dennis Todey
State Climatologist
South Dakota State Univ.
dennis.todey@sdstate.edu
605-688-5141











General Information

Providing climate services to the Central Region

- Collaboration Activity Between:
 - State Climatologists
 - Doug Kluck & John Eise (NOAA/NWS)
 - American Association of State Climatologists
 - * Midwest and High Plains Regional Climate Centers
 - National Drought Mitigation Center/USDA

Next Regular Climate/Drought Outlook Webinar

- * May 15, 2014 (1 PM CDT)
- * May 1, 2014 (1 PM CDT) Special Missouri River
- Access to Future Climate Webinars and Information
- * http://www.drought.gov/drought/content/regionalprograms/regional-drought-webinars
- * http://mrcc.isws.illinois.edu/webinars.htm
- * http://www.hprcc.unl.edu/webinars.php
- Operator Assistance for questions at the end

Agenda

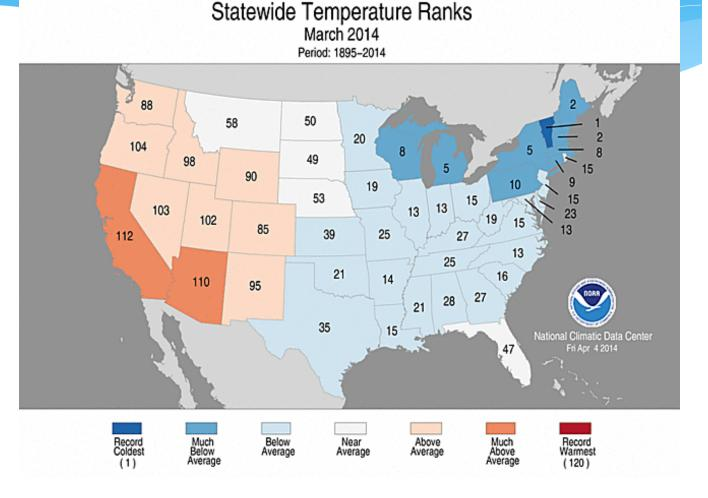
- * Current Conditions
- * Impacts
 - Great Lakes
 - * Missouri River
 - * Wheat Belt
 - General Spring Ag
- * Outlooks
 - * El Nino

Review/Current Conditions

March Temperature Recap

The pattern shows a clear ridge – trough pattern across the country.

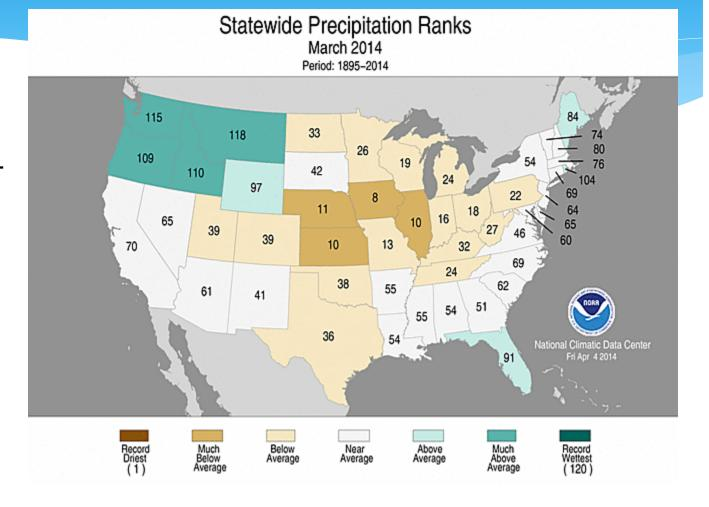
Persistent cold Great Lakes and eastern half of country

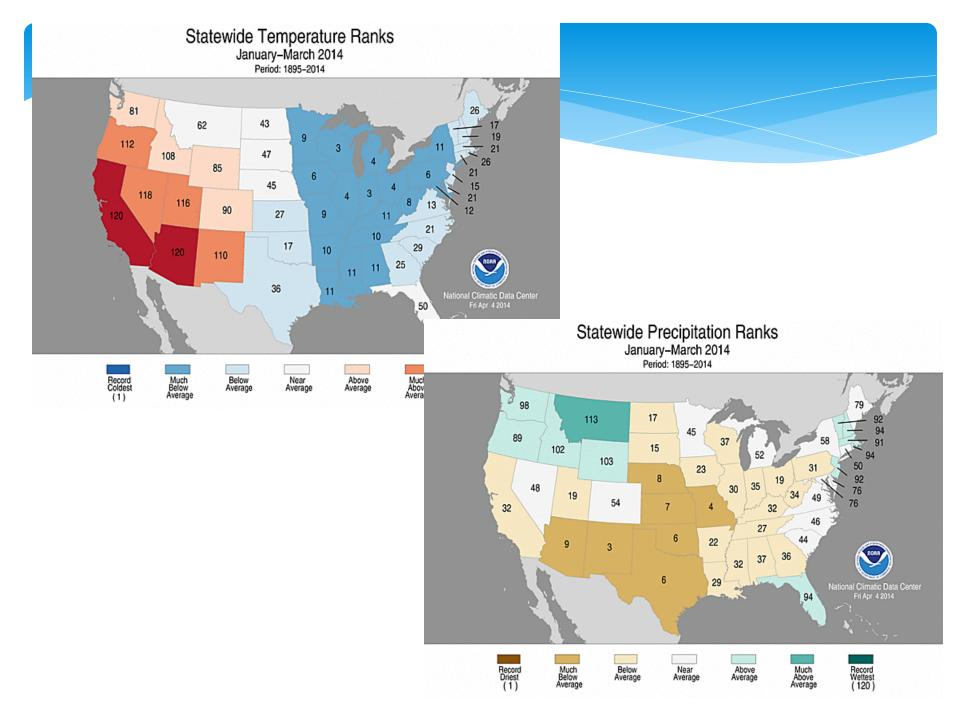


March Precipitation Recap

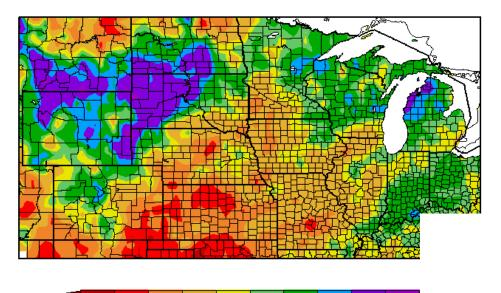
Dry corn belt and Midwest

Wet in northwest – Missouri River headwaters





Percent of Normal Precipitation (%) 10/1/2013 - 4/15/2014

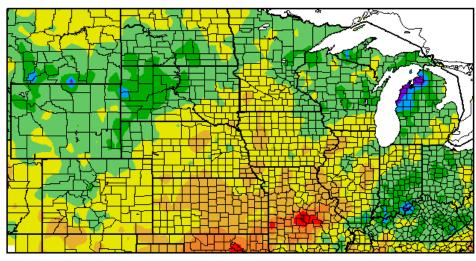


Water Year (Oct. 1) precipitation

Departure from Normal Precipitation (in) 10/1/2013 - 4/15/2014



Wet northwest – dry central/southwest

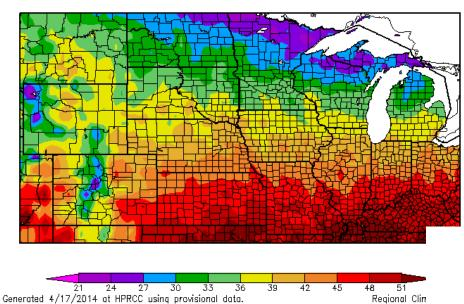


http://www.hprcc.unl.edu/maps/current/

HPRCC – Regional Climate Centers



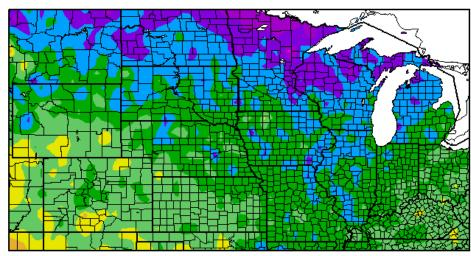
Temperature (F) 3/18/2014 - 4/16/2014



Still generally cool – worst north

Most recent 30-day temperatures

Departure from Normal Temperature (F) 3/18/2014 - 4/16/2014

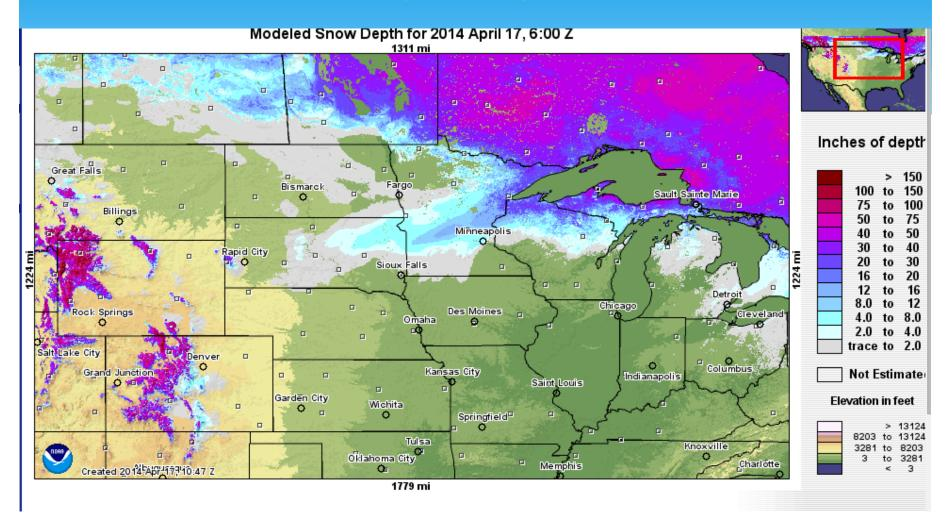


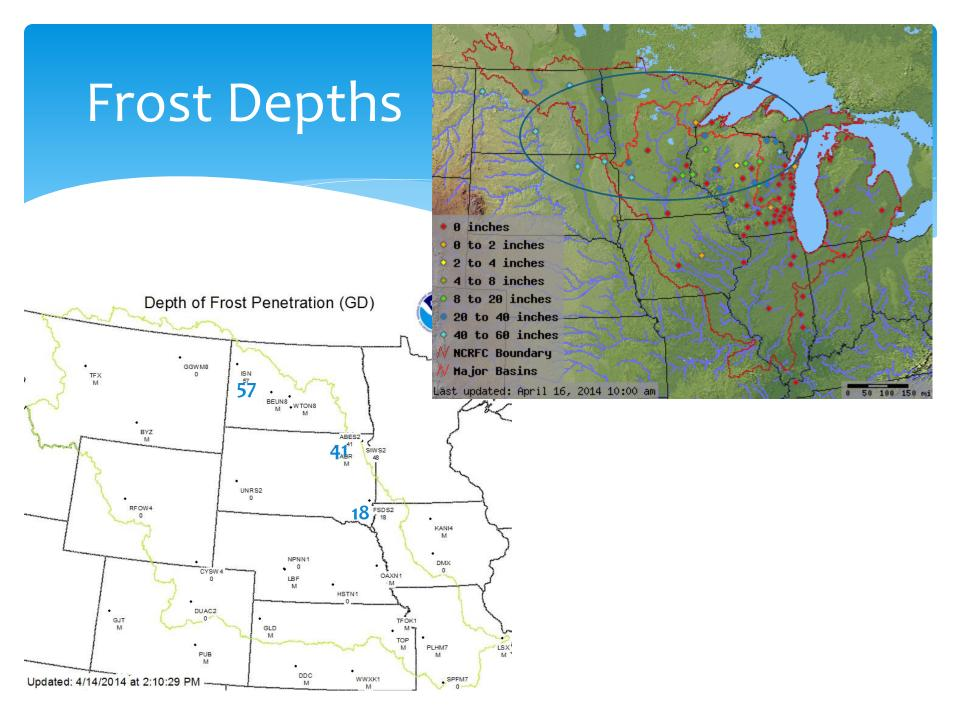
http://www.hprcc.unl.edu/maps/current/

HPRCC – Regional Climate Centers



Snow cover



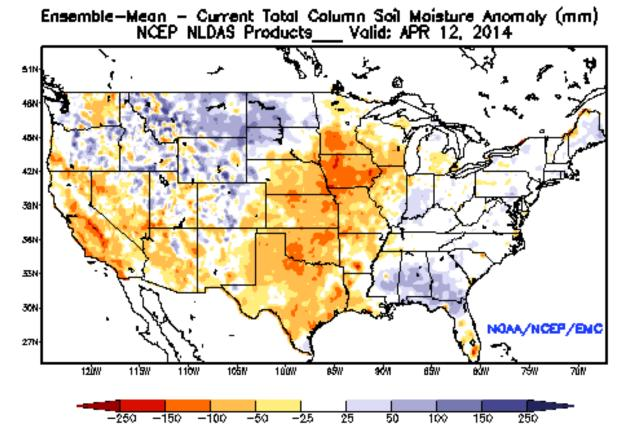


Soil Moisture and Recovery

Wet area in the northern Plains

Central Corn Belt and Winter wheat belt drier

Recent rains some recovery and frost removal







U.S. Drought Monitor North Central

April 15, 2014

(Released Thursday, Apr. 17, 2014)
Valid 8 a.m. EDT

Drought Conditions (Percent Area)

				1		
	None	D0	D1	D2	D3	D4
Current	59.56	16.32	13.07	8.69	2.37	0.00
Last Week 4/8/2014	56.48	17.94	14.93	8.66	1.98	0.00
3 Month's Ago 1/14/2014	58.10	20.49	13.17	7.15	1.08	0.00
Start of Calendar Year 12/31/2013	58.55	20.04	13.18	7.15	1.08	0.00
Start of Water Year 10/1/2013	37.82	26.00	20.08	14.87	1.22	0.00
One Year Ago 4/16/2013	43.31	11.11	13.76	12.54	16.63	2.65

Intensity:

D0 Abnormally Dry
D1 Moderate Drought
D2 Severe Drought

The Drought Monitor focuses on broad-scale conditions. Local conditions may vary. See accompanying text summary for forecast statements.

Author:

Brian Fuchs National Drought Mitigation Center









Impacts

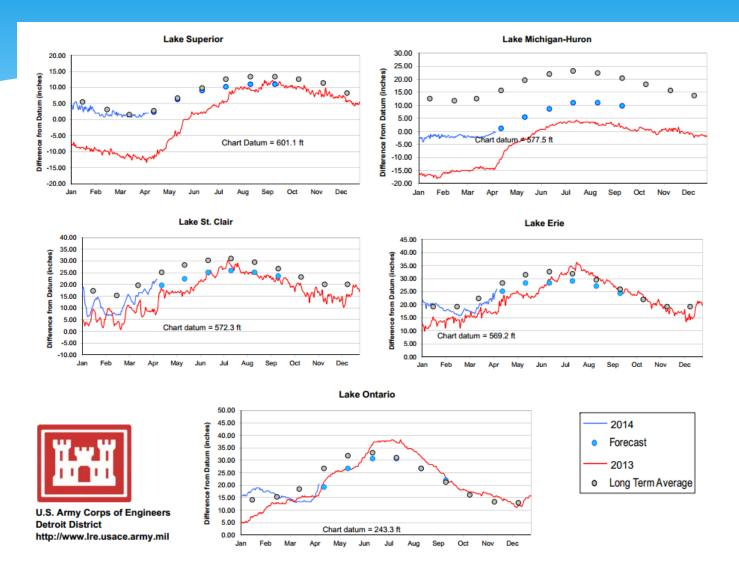
Impacts

Great Lakes

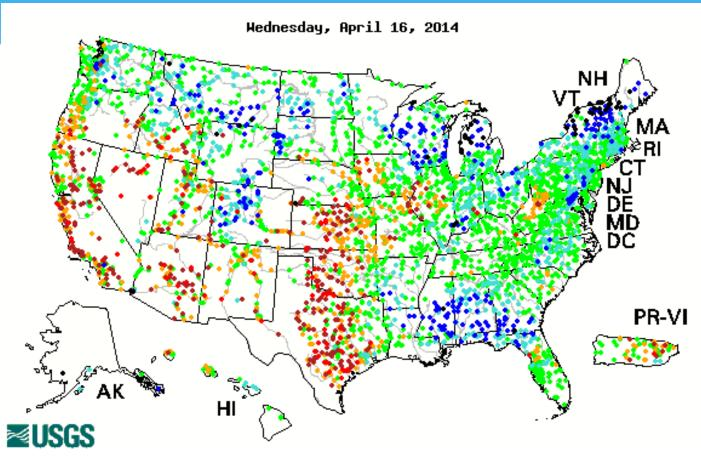
Great Lakes

- * Still frozen (40.6%) peak 92% highest since 1979
- * Slowing start of shipping season
 - * Steel mills southern lakes short on iron ore
 - Port Green Bay no ships usually first by April 3
 - * Shifting transport to truck/train or delaying
- * Helped levels recover
 - * Additional run-off from snow
 - Frozen cover limited winter evaporation

Great Lakes Levels



7-Day Average Streamflow



Thursday, 17 Apr. 2014

Explanation - Percentile classes						
•		<u> </u>	•			•
Low	<10	10-24	25-75	76-90	>90	High
LOW	Much below normal	Below normal	Normal	Above normal	Much above normal	High

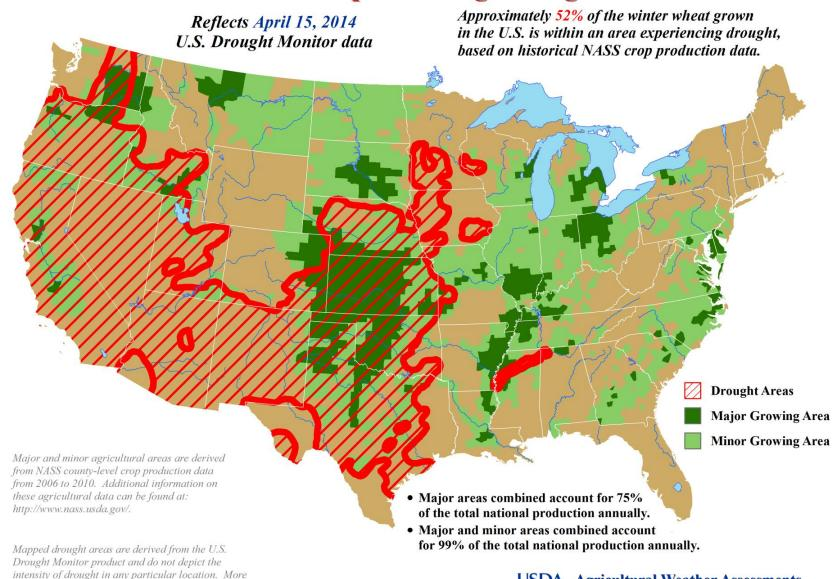
Impacts

Wheat Belt

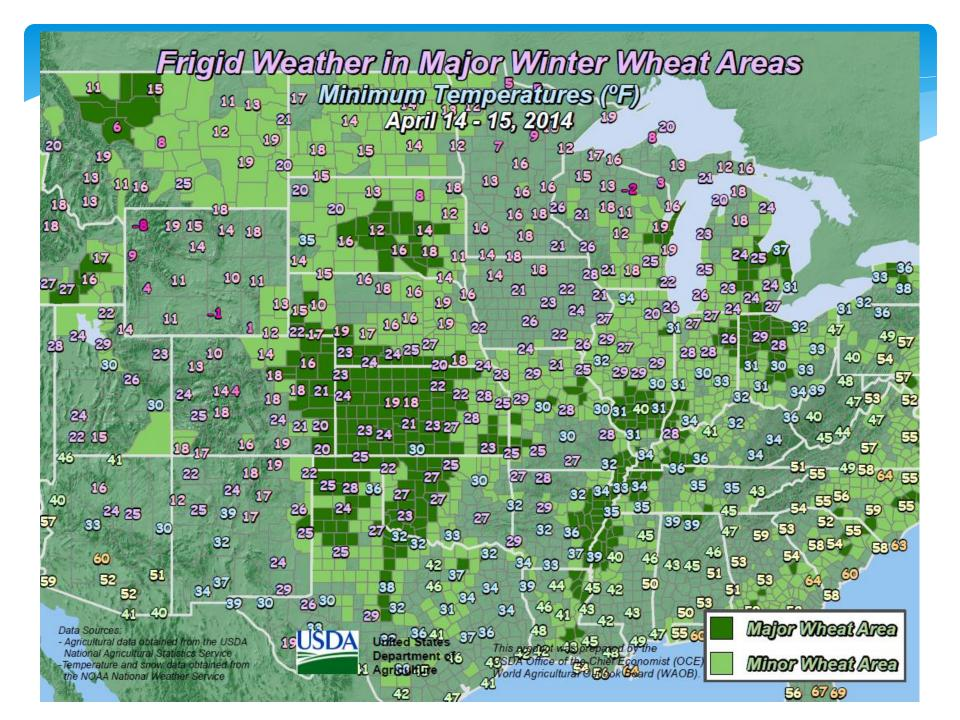
U.S. Winter Wheat Areas Experiencing Drought

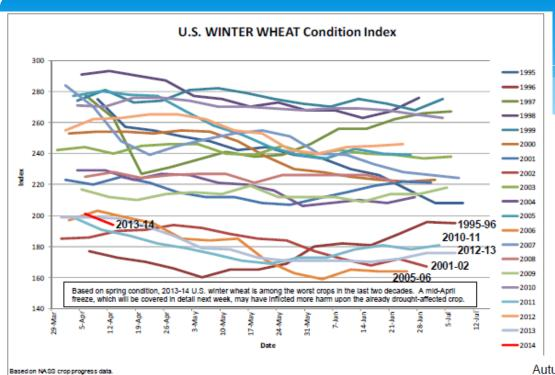
information on the Drought Monitor can be found

at: http://droughtmonitor.unl.edu/.

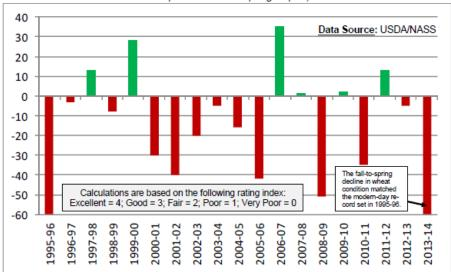








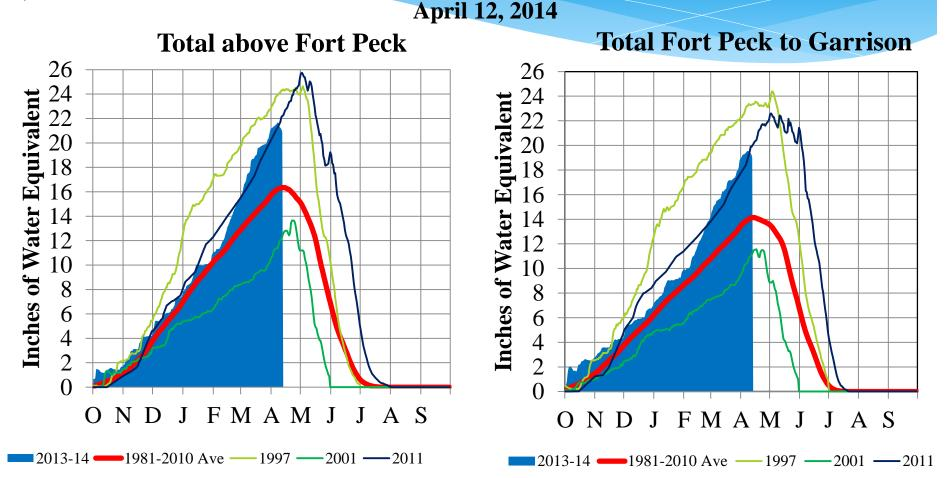
Autumn to Spring Change in U.S. Winter Wheat Condition From the Last Autumn Report to the First Spring Report, 1995-96 to 2013-14



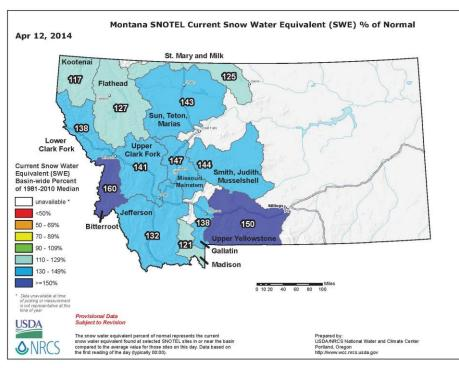
Impacts

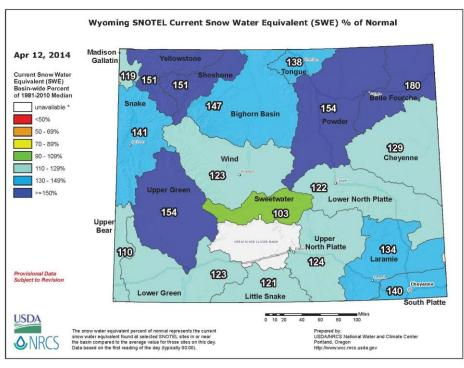
Missouri River/Flooding

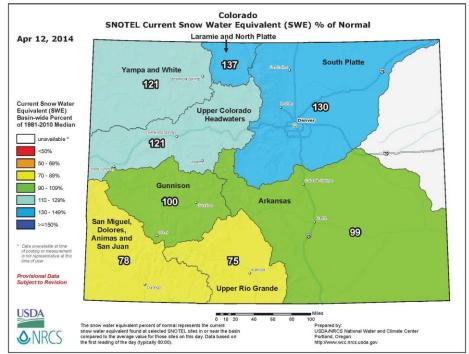
Missouri River Basin – Mountain Snowpack Water Content 2013-2014 with comparison plots from 1997*, 2001*, and 2011



On April 12, 2014 the mountain snowpack in the "Total above Fort Peck" reach was 20.9", 127% of the 1981-2010 30-year average. The mountain snowpack in the "Total Fort Peck to Garrison" reach was 19.0", 135% of the 1981-2010 30-year average. By April 1 normally 97% of the peak has accumulated. The Missouri River basin mountain snowpack normally peaks near April 15.



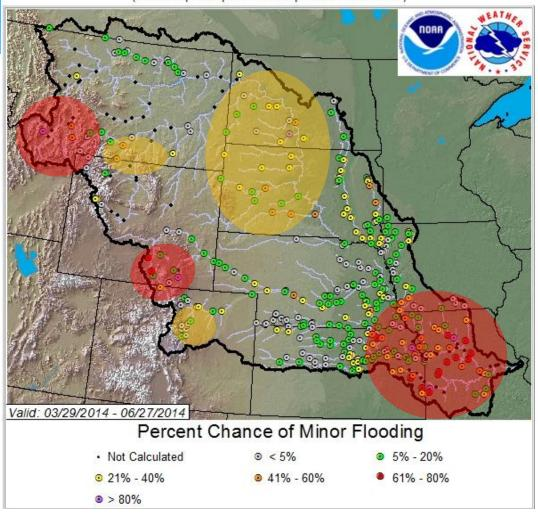




MISSOURI BASIN RIVER FORECAST CENTER

Probabilities of exceeding Minor Flood Levels

(click on specific points to view probabilistic outlooks)



Rivers likely to experience minor (and maybe moderate) flooding

- Big Hole River, MT
- Gallatin River, MT
- North Platte, WY
- Laramie, WY
- Marais des Cygnes—Osage River basin, KS &MO
- Grand River, MO
- Chariton River, MO
- Platte River, MO
- Missouri River, some reaches
- Smaller streams in MO & extreme eastern KS

Areas to watch:

Smaller streams in

MISSOURI BASIN

SPRING FLOOD SUMMARY

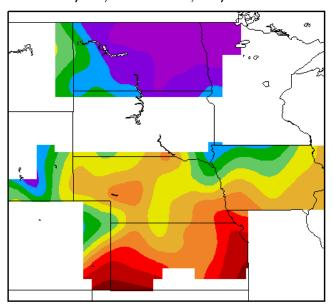
- Above average mountain snowpack. Typical accumulation season nearing end.
- Insignificant plains snowpack.
- Northern Plains soils beginning to thaw, but very wet.
- Significant flooding has already occurred due to lower elevation mountain snowmelt and plains snowmelt. But this flooding was greatly enhanced by ice-covered rivers.
- Ice-jam induced flooding is no longer a threat!!!
- Only minor and isolated flooding is expected due to the mountain snow runoff alone.
- Have to keep watch on western portions of the Dakotas, as rain events could lead to localized minor flooding.
- Minor-to-moderate flooding due to thunderstorms highly likely to continue in eastern Kansas and Missouri for next few months. Not atypical!!!!

Impacts

Spring Ag Activity

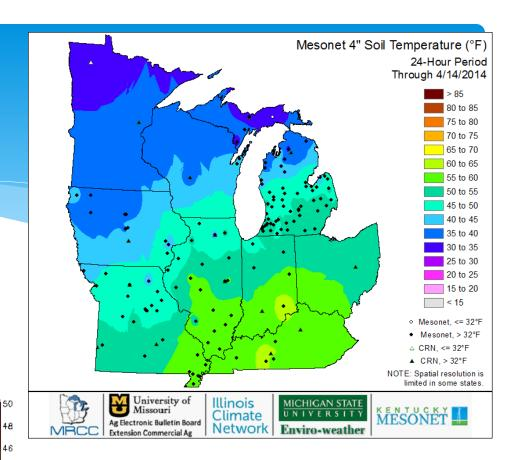
Soil temperatures

Soil Temperature (F at 4 inches) 4/15/2014 - 4/15/2014



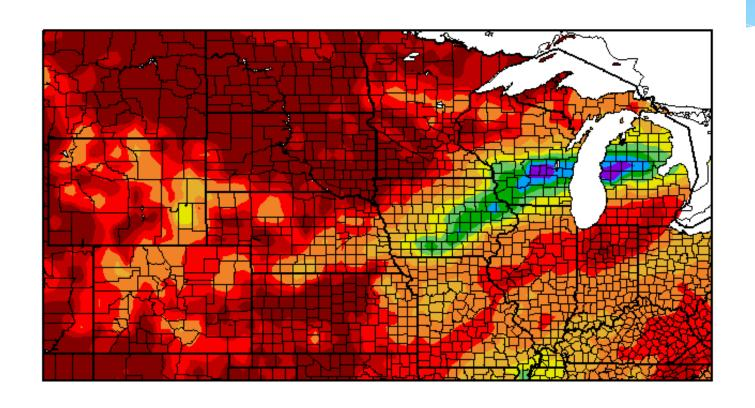
30

High Plains Regional Climate Center Generated 4/16/2014 using AWDN data.



Last 7 day precipitation

Precipitation (in) 4/10/2014 - 4/16/2014



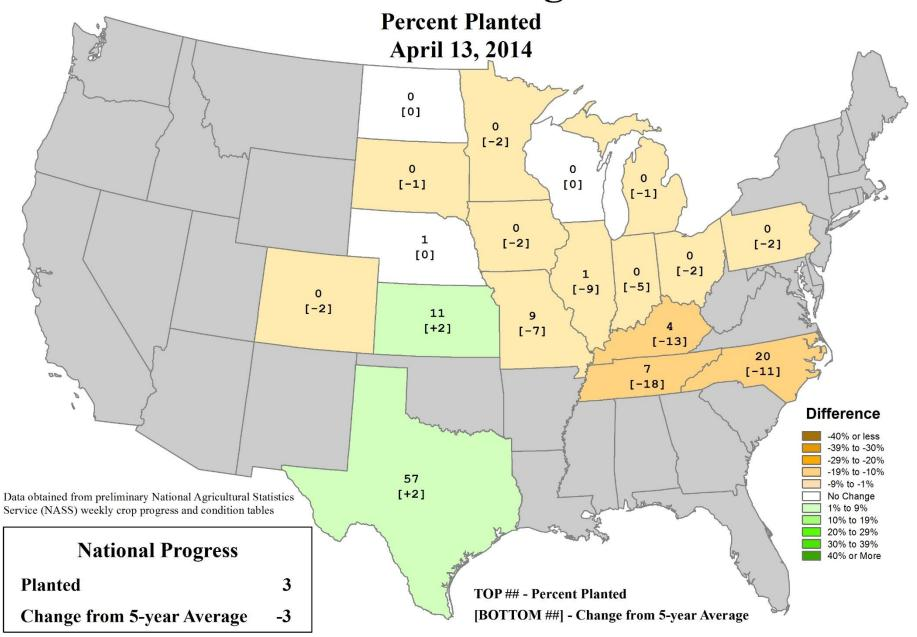
Planting Progress

Corn Percent Planted						
	Prev	Prev	Apr 13	5-Yr		
	Year	Week	2014	Avg		
co	0	NA	0	2		
IL	1	NA	1	10		
IN	0	NA	0	5		
IA	0	NA	0	2		
KS	3	4	11	9		
KY	6	NA	4	17		
MI	0	NA	0	1		
MN	0	NA	0	2		
MO	7	2	9	16		
NE	0	NA	1	1		
NC	25	NA	20	31		
ND	0	NA	0	0		
ОН	1	NA	0	2		
PA	1	NA	0	2		
SD	0	NA	0	1		
TN	10	2	7	25		
TX	56	54	57	55		
WI	0	NA	0	0		
18 Sts	2	NA	3	6		
These 18 States planted 91%						
of last year's corn acreage.						

Oats Percent Planted					
	Prev	Prev	Apr 13	5-Yr	
	Year	Week	2014	Avg	
IA	19	7	29	51	
MN	1	NA	0	24	
NE	56	7	28	51	
ND	0	NA	0	4	
ОН	22	1	6	32	
PA	26	NA	4	35	
SD	15	NA	16	22	
TX	100	100	100	100	
WI	0	NA	0	21	
9 Sts	38	NA	9	47	
These 9 States planted 65%					
of last year's oat acreage.					

Spring Wheat Percent Planted					
	Prev	Prev	Apr 13	5-Yr	
	Year	Week	2014	Avg	
ID	45	31	56	31	
MN	0	NA	0	13	
MT	6	NA	3	8	
ND	0	NA	0	5	
SD	6	NA	6	22	
WA	48	20	46	42	
6 Sts	5	NA	6	NA	
These 6 States planted 99%					
of last year's spring wheat acreage.					

U.S. Corn Progress



Agricultural issues

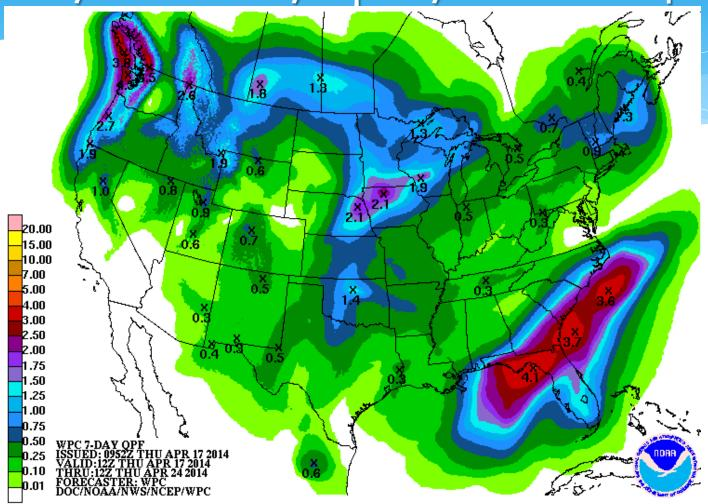
- Soil temperature limiting
- Soil moisture a little dry west moist east (IN-OH MI)
- * Planting progress slowed still early
 - * Some small grains
 - * Corn in southern corn belt
 - Field work tillage, fertilizer app./N
- Livestock losses near/below average fortunate after huge fall losses
- Concerns over winter freeze damage
 - * Winter wheat
 - Hort Crops MI some damage reported already

Outlooks

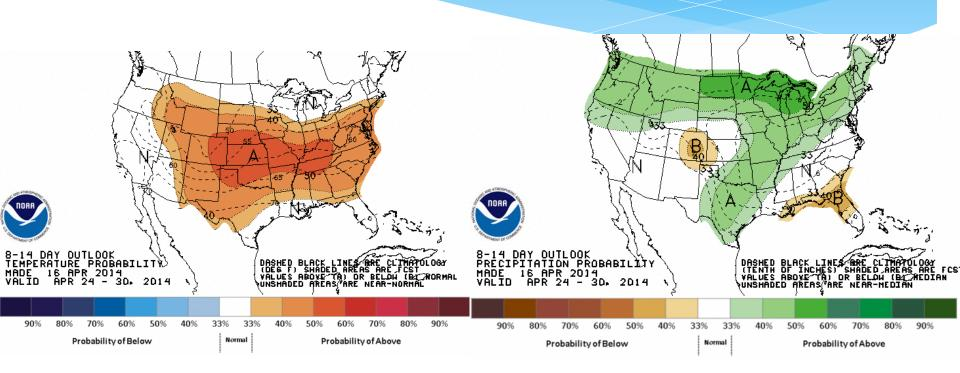
Climate Outlooks

- * 7-day precipitation forecast
- * 8-14 day outlook
- * May
- * 3 Months (May-July)
- * Seasonal Drought Outlooks
- * El Nino

7-day Quantitative Precipitation Forecast Valid: 7 AM Thu 17 Apr- 7 AM Thu 24 Apr



Temperature and Precipitation Probabilities for 24 Apr. – 30 Apr. 2014

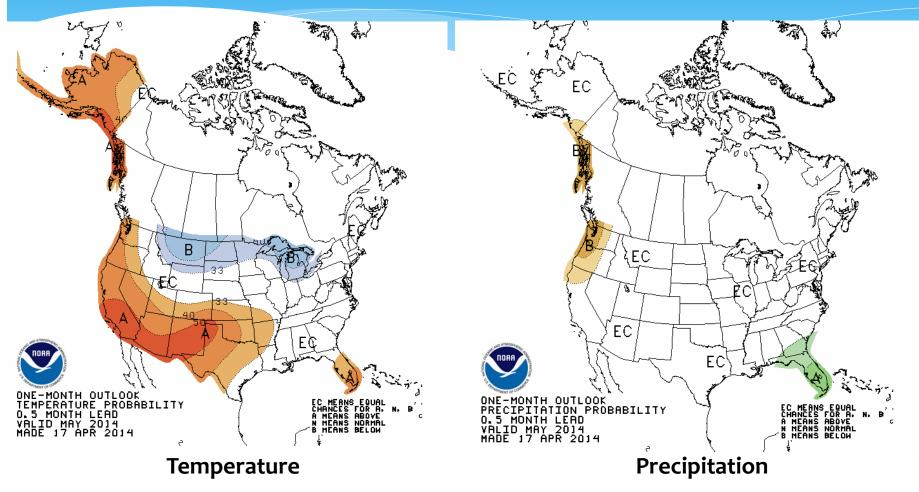


Temperature

Precipitation

http://www.cpc.ncep.noaa.gov/products/predictions/814day/index.php

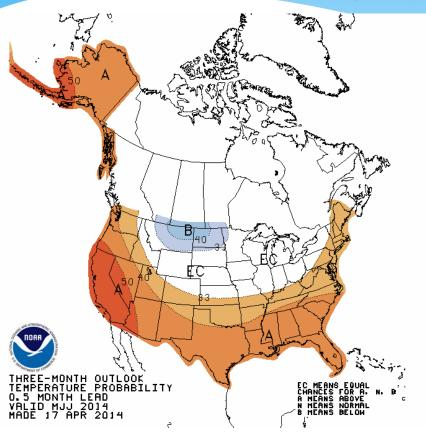
May Temperature and Precipitation Probabilities



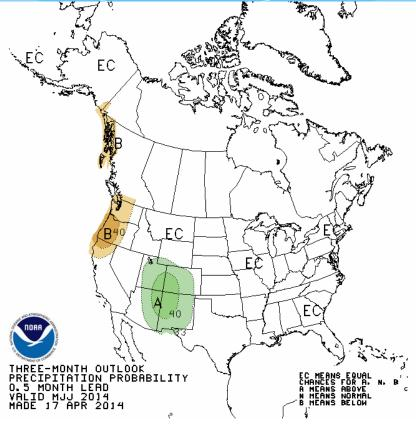
http://www.cpc.ncep.noaa.gov/products/predictions/30day/

3 Month Temperature and Precipitation Probabilities

(May – July)



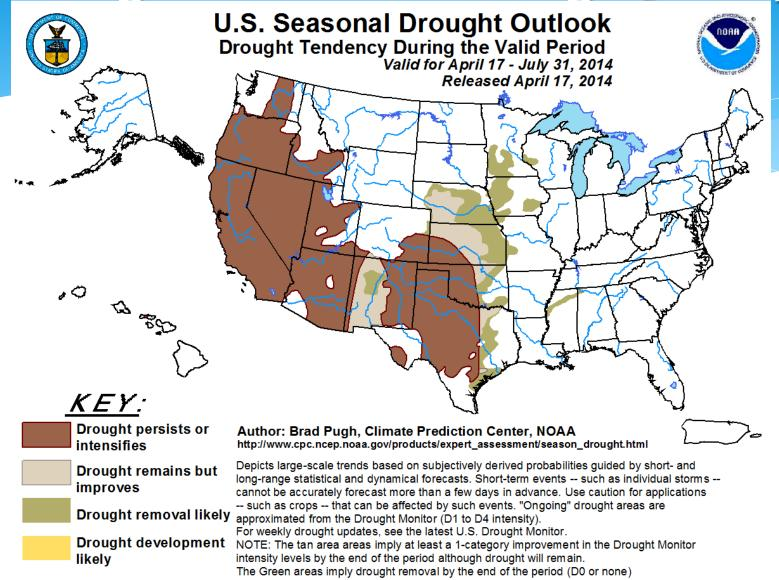
Temperature



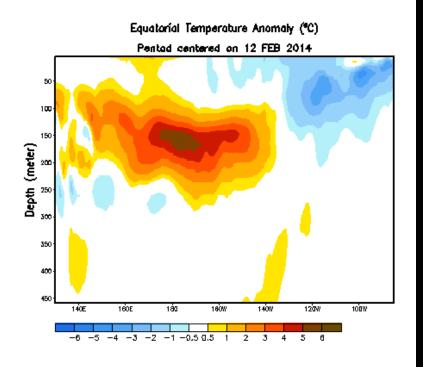
Precipitation

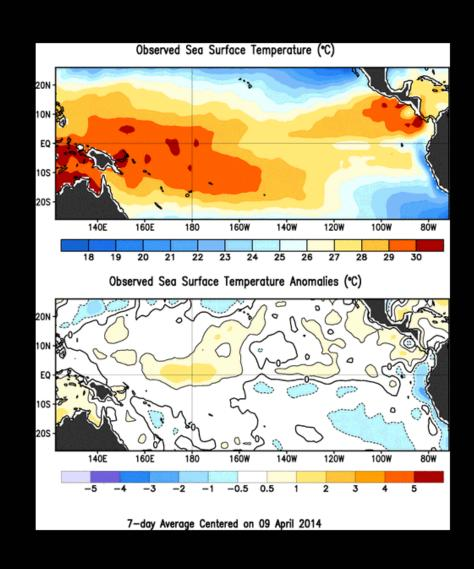
http://www.cpc.ncep.noaa.gov/products/predictions/long range/seasonal.php?lead=1

Drought Outlook through 31 July



Warm water progression in Pacific



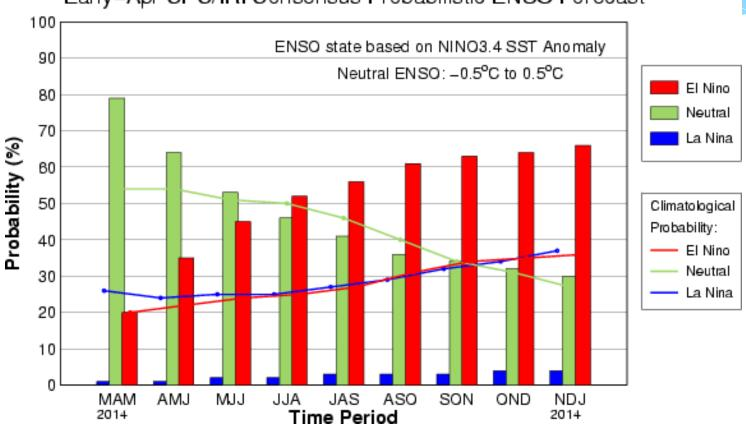


CPC/IRI Probabilistic ENSO Outlook

(updated 10 April 2014)

El Nino likely is likely through the Northern Hemisphere fall 2014.





Summary - Conditions

- * Generally cool 30 day more recent warm late freeze
- * Slow start to ag activity impacting winter wheat
- * Soils cool some still frozen north
- * Soil moisture higher NW drier central to SW wet east
- Monitoring Missouri and tribs for flooding some likely/has occurred
- * Great Lakes frozen recovering levels slowing commerce

Summary - Outlooks

- * ENSO-neutral transitioning to El Nino
- Cooler expected northern plains/Great Lakes
- * Wet more likely only in CO not well defined elsewhere
- * Drought will conditions south and west slight improvement likely central
- * Some spring flood potential convective and snow melt area. Continue to monitor the Missouri.
- * Good runoff from all mountain areas

Further Information - Partners

Today's and Past Recorded Presentations and:

- http://mrcc.isws.illinois.edu/webinars.htm http://www.hprcc.unl.edu
- NOAA's National Climatic Data Center: www.ncdc.noaa.gov
 - Monthly climate reports (U.S. & Global): www.ncdc.noaa.gov/sotc/
- NOAA's Climate Prediction Center: www.cpc.ncep.noaa.gov
- Climate Portal: <u>www.climate.gov</u>
- U.S. Drought Portal: www.drought.gov
- National Drought Mitigation Center: http://drought.unl.edu/
- State climatologists
 - * http://www.stateclimate.org
- Regional climate centers
 - * http://mrcc.isws.illinois.edu
 - * http://www.hprcc.unl.edu

Thank You and Questions?

* Questions:

- * Climate:
- * Dennis Todey: dennis.todey@sdstate.edu, 605-688-5141
- * Doug Kluck: doug.kluck@noaa.gov, 816-994-3008
- * John Eise: john.eise@noaa.gov, 816-268-3144
- * Mike Timlin: mtimlin@illinois.edu; 217-333-8506
- * Natalie Umphlett: numphlett2@unl.edu; 402 472-6764
- * Brian Fuchs: <u>bfuchs2@unl.edu</u> 402 472-6775
- * Weather:
- * crhroc@noaa.gov